



Article Beyond the Embankments: Virtual Training on Human–River Interaction for Fostering Safer Behaviors during Flood Emergencies

Alice Bettelli^{1,*}, Elena Zanella^{1,2}, Leonardo Pierobon¹, Valeria Orso^{1,3}, Patrik Pluchino^{1,3}, Anna Spagnolli^{1,3}, Michele Ferri² and Luciano Gamberini^{1,3}

- ¹ Department of General Psychology, University of Padova, 35131 Padova, Italy; elena.zanella@distrettoalpiorientali.it (E.Z.); leonardo.pierobon.2@phd.unipd.it (L.P.); valeria.orso@unipd.it (V.O.); patrik.pluchino@unipd.it (P.P.); anna.spagnolli@unipd.it (A.S.); luciano.gamberini@unipd.it (L.G.)
- ² District Basin Authorities of the Eastern Alps, 30121 Venezia, Italy; michele.ferri@distrettoalpiorientali.it
- ³ Human Inspired Technology Research Centre, University of Padova, 35121 Padova, Italy
- * Correspondence: alice.bettelli@unipd.it

Abstract: Floods are an increasingly frequent phenomenon with catastrophic consequences for citizens and cities. Virtual reality (VR) has become a valuable training tool, simulating inaccessible or hazardous situations like emergencies and risk environments. This study evaluates a designed virtual training simulating a riverbank flood scenario. Beyond imparting factual knowledge, this environment aims to facilitate experiential learning by enabling users to repeatedly practice correct behaviors safely. We investigate the impact that different tutorials have on the ability of users to comprehend and retain the knowledge conveyed during the VR experience. To achieve this, three training experiences with different levels of contextualization and interaction tutorials were compared in a between-participant design. Data collection involved both self-reported measures (e.g., questionnaire) and objective measures (e.g., behavioral data). The results demonstrate the effectiveness of the virtual environment in acquiring knowledge of flood contents, particularly when the tutorial offers high levels of interaction, thereby reducing cognitive load. Furthermore, we observed that a lower level of contextualization in the tutorial phase enhances user efficiency in acquainting themselves with the virtual environment. This study emphasizes the potential of virtual training in augmenting preparedness, providing a valuable framework for the development of experiential learning tools in flood emergencies.

Keywords: human–river interaction; immersive virtual reality; flood emergency; sustainable emergency training; tutorial

1. Introduction

Watercourses are a foundational part of many cities, as they have promoted cultural and economic development [1]. Yet, they can also represent a significant threat for citizens, agriculture, tourism, productive activities, ecosystems, biodiversity, and environmental and archaeological heritage [2]. This is especially true in the recent years characterized by climate change with an increasing frequency of extreme weather events. Floods are hydrogeological instability phenomena that have increased in frequency because of land consumption and climate change and that increasingly affect areas rich in watercourses, such as Italian territory, as highlighted by the National Research Council (CNR) with the Research Institute for Hydrogeological Protection (ISPRI) [3]. The risk related to floods can be conceived as consisting of four interconnected factors, namely hazard, vulnerability, exposure, and risk [4]. Notably, the outcome of the first three factors will affect the latter. While structural prevention measures have an impact on hazards, non-structural measures,



Citation: Bettelli, A.; Zanella, E.; Pierobon, L.; Orso, V.; Pluchino, P.; Spagnolli, A.; Ferri, M.; Gamberini, L. Beyond the Embankments: Virtual Training on Human–River Interaction for Fostering Safer Behaviors during Flood Emergencies. *Sustainability* **2023**, *15*, 14855. https://doi.org/ 10.3390/su152014855

Academic Editors: G. Mathias Kondolf, Amir Gohar and Yves-François Le Lay

Received: 16 September 2023 Revised: 6 October 2023 Accepted: 11 October 2023 Published: 13 October 2023



Copyright: © 2023 by the authors. Licensee MDPI, Basel, Switzerland. This article is an open access article distributed under the terms and conditions of the Creative Commons Attribution (CC BY) license (https:// creativecommons.org/licenses/by/ 4.0/). such as training, impact the adaptive and coping capacity of the population, influencing the residual risk. In this picture, the ability of citizens to promptly recognize and react to the first signs of upcoming inundation is of paramount importance not only to save lives but also to protect the urban environment and local businesses and ensure sustainability.

Virtual reality (VR) is a known valuable tool for delivering learning experiences about high-risk situations, e.g., during a fire [5,6]. More specifically, VR environments can be purposefully designed to enable users to practice correct behaviors in safe simulated emergency situations, aiming to equip them with the knowledge and resources needed to implement effective coping strategies when they will face actual high-risk environments. Virtual training has also been considered a solution in contexts where traditional face-to-face meetings are not possible, such as during the COVID-19 confinement [7]. Furthermore, the increasing availability and affordability of VR headsets have made VR experiences accessible to the wider public [8]. However, there is still a lack of in-depth research on what kind of content should be included to effectively convey factual and behavioral knowledge. Furthermore, previous research has neglected the impact that the preliminary stage of learning how to operate the environment, namely the training phase, has on users' ability to focus on the actual contents during the virtual simulation.

To address the gaps outlined above, the present study had a twofold aim. Firstly, it was meant to assess the educational impact of the VR experience by combining both self-report and objective data. Secondly, we aimed to measure the impact that three training experiences, differing in the level of contextualization and interaction, have on the ability of users to comprehend and retain the knowledge conveyed during the VR experience.

1.1. Virtual Reality Emergency Training

VR technology has been successfully used for educational purposes in the emergency field, such as teaching the correct procedures to implement in risky situations, usually through immersive serious games [9,10]. Various studies have explored the potential of VR for simulating different types of emergencies, including earthquakes [11,12], wildfires [13,14], and military or terrorist attacks [15]. Recently, the increased frequency and intensity of extreme meteorological events have led researchers to also investigate VR for the prevention of typhoons [16] and floods [17–19]. In particular, concerning floods, previous works have addressed different aspects. For example, Fujimi and Fujimura [19] proposed a VR application focused on the promotion of efficient decisions during evacuation. They observed that users react to environmental and social cues in the virtual environment. Differently, Mol and colleagues [18] used virtual reality to increase risk perception, coping evaluation, negative emotions, and harm reduction behavior through a simulated flood experience. D'Amico and colleagues [17] developed a non-immersive experience for flood emergency training, showing a significant increase in self-efficacy and safety knowledge after the VR experience. Besides being scarce, previous studies on the use of VR for addressing the risks related to river floods failed to consider important psychological factors, e.g., cognitive load, that impact users' ability to effectively comprehend and retain the content.

1.2. Psychological Factors Involved in the Learning Experience in VR

When designing and developing an immersive virtual reality (IVR) experience whether it involves a computer automatic virtual environment (CAVE) or head-mounted displays (HMDs)—meant to deliver educational content, focusing on the realism of the digital environment is not enough to make it effective. Indeed, there are several psychological factors that need to be carefully considered to make it successful. Mikropoulos and Natsis [20] identified immersion and presence as key factors, where the former refers to a quantifiable characteristic of the VR system that encompasses the objective level of sensory fidelity, while the latter is the user's psychological response within the VR system [21,22]. Thanks to immersion and interaction, VR educational environments can be more engaging compared to traditional ones. In particular, immersion isolates the user from distractions, while interaction enables active learning [12].

Additionally, it is crucial to distinguish between two types of knowledge transmission: practical learning and skill acquisition and conceptual learning [23]. The former refers to what are appropriate and inappropriate behaviors during a flood, while the latter includes understanding the alert indicators of an upcoming flood.

A further key factor to consider is the users' proficiency at navigating and interacting with the virtual environment. Previous research suggests that, in some cases, the negative learning outcomes may be due to a lack of expertise with the commands for controlling the environment [24]. Moreover, while IVR can increase motivation, it can also put a strain on cognitive load, thus hindering learning outcomes [25]. Specifically, four factors mainly impact cognitive load in IVR experiences, some of which can be improved through experience design [26]. Of these, two cannot be manipulated through experience design, namely individual differences and the user's previous experience. However, the other two, namely task formulation and environment design, can be addressed. In particular, the design factors of an immersive virtual reality environment that affect the cognitive load concern the number of visual components, the environmental realism and fidelity, the learning and information presentation methodologies, but also the design of the training experience meant to teach the user how to interact with the environment [27]. According to some authors, the training experience, namely the tutorial, can be the ideal tool to address the novelty effect generated by the use of new and relatively unfamiliar technologies such as head-mounted displays [28]. In this context, novelty refers to the experience and/or information that individuals perceive as unexpected, surprising, and new [29]. While the novelty effect can have positive consequences, such as increasing motivation and perceived usability [30], it can also generate disorientation and fuel extraneous cognitive load [28]. The latter arises from extraneous processes that do not directly contribute to learning, often driven by inadequate instruction design and the presence of distractions. Finally, germane load is the one relevant to the material to be learned [31,32].

Further research has highlighted how the possibility of learning interactions in the physical world can have positive effects when these interactions are simple [33]. On the other hand, IVR seems to support situated learning that occurs in contexts similar to those in which what has been learned is subsequently applied [34].

Therefore, the actual impact of tutorials on the learning experience made in IVR is still unclear. In order to tackle this ambiguity, in the present work, three different tutorials have been created, each differing in a single characteristic in order to investigate how the levels of contextualization and interaction experienced by the user during the training phase, namely in the tutorial, have on the learning experience.

2. Materials and Methods

2.1. Safer Water Simulation

The scenario features a riverside town developed based on a series of co-design activities presented in a previous work [35] and a preliminary evaluation of the first prototype version by experts.

The virtual environment was developed using the Unity graphics engine (release 2020 LTS) and the software Blender (version 3.0 LTS) for 3D modeling. The target device for implementing the experience was the Virtual Reality headset Meta Quest 2 (Qualcomm Snapdragon XR2, RAM 6 GB LPDDR4X, storage 128–256 GB, display RGB LCD 1832 \times 1920 per eye, 60–120 Hz, 6DoF, Touch controllers).

The user impersonates a member of the Civil Protection who has been called to carry out an inspection and understand if it is necessary to declare a state of emergency. The experience spans two time domains: one prior to the river embankment failure and the other following this event. These two different phases are characterized by specific tasks. In the first phase of the experience, the user receives a virtual phone call from a colleague who urges him to look around and report the presence of any danger indicators near the embankment within 5 min.

As represented in Figure 1, 10 target stimuli (danger indicators) have been positioned near the embankment, belonging to 5 main categories.

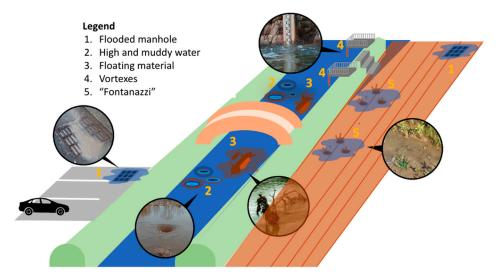


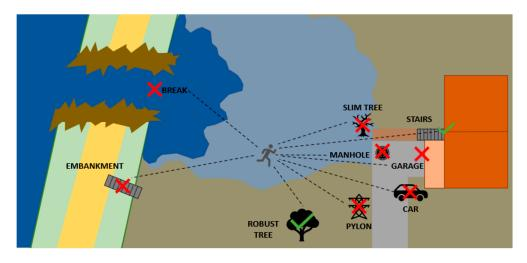
Figure 1. The categories of danger indicators: rising water from the subsoil (e.g., flooded manhole, puddles); high river level and muddy water (that could be seen by the hydrometer); floating materials along the riverbed (e.g., branches, waste); whirling eddies along the riverbed, with particular reference to the riversides; and finally, leakage of cloudy water near the embankment ("fontanazzi").

The user has a virtual tablet displaying hidden categories with question marks. The name of each category is revealed as the participant selects the flood danger indicators located near the embankment, providing the number of missing indicators. Additionally, a timer shows the user the remaining time for the inspection (Figure 2).



Figure 2. (a) The user finding and selecting one of the indicators; (b) the user looking at the virtual tablet where they can see the missing indicators to be found.

This exploratory phase ends when the user has identified and selected all of the danger indicators or at the end of the 5 min allocated to this phase. In both cases, the colleague would start a new phone call, introducing a new task, that is, to reach a position indicated on the virtual tablet where other colleagues from the Civil Protection would arrive to secure the area (Figure 2). The point indicated on the map is located near the river, and once the participant has reached it, the river embankment breaks, introducing the user to the final phase of the experience: escaping from the flood to a safe place. This time, the task is introduced by the sound of shouts from a distance urging them to save themselves. At this



point, the user has to run away and reach a safe place; there are different possibilities of success and failure in the area, as represented in Figure 3.

Figure 3. Illustration of the various spots representing either a success (marked with a green tick) or a failure (marked with a red cross).

If the user fails to reach a safe location or performs a dangerous action, they receive feedback explaining the negative consequences of their actions and the second phase of the experience is restarted automatically. After the user has reached a safe spot, different options to make a phone call would appear on the virtual tablet (Figure 4), making them choose to either contact their family members or the emergency services. Only the correct choice of calling the emergency services would make the experience end. If the participant chose to call their family, a recorded voice would reply telling them that the telephone line was overloaded and they had to retry.



Figure 4. (a) The user looking for a safe location; (b) the user looking at the virtual tablet showing the options of calling family members of emergency services.

At this point, the user receives feedback on their performance. In particular, the danger indicators found, the number of wrong choices in the escape phase, and the time taken to complete the experience are provided.

The Tutorials Presented in Safer Water

The training phase is crucial for teaching people how to interact with the virtual environment; therefore, a tutorial was included before the experience began [36]. More specifically, the tutorial aimed to familiarize the user with the commands of the controllers, so that once the actual experience began, the user could focus on the learning content. The

tutorial consisted of four distinct sections, one for each of the interaction types that participants needed to learn: (i) horizontal movement (teleportation [37]); (ii) vertical movement (teleportation pointing the controller upward); (iii) object selection in the environment (ray casting and the right-hand controller trigger); and (iv) help functionality, that is, a command that participants could use to recall all the interactions.

Within the tutorial, tooltips were provided to teach the interactions, which are textual instructions anchored to the right-hand controller [36]. After the tutorial, a brief test assessing their level of proficiency with the learned commands was performed.

As mentioned above, research on how to design and implement tutorials in the context of VR simulation to teach safe behaviors is still scarce. To investigate the role of contextualization and interaction, three different tutorials were developed (Figure 5), each differing in the level of contextualization and interaction.




Figure 5. (a) No context tutorial N; (b) Context tutorial C; (c) Video tutorial V.

The first tutorial, labeled as No context, is characterized by a low level of contextualization and a high level of interactivity. In particular, it features a plain setting, which comprises four grey rooms featuring geometric elements, and it lacks any natural element that may refer to the fluvial or alluvial context. Moreover, in this tutorial, the user can directly interact with the environment by using the controllers. The second tutorial, labeled as the Context tutorial, features a high level of contextualization and a high level of interactivity. Indeed, it is set in the Safer Water river context, and it features natural and realistic elements. Also in this case, the user can directly interact by using the controllers. Finally, the third tutorial, labeled as Video tutorial, has a low level of contextualization and a low level of interactivity. In this case, the participant watched a video that was set in the Safer Water river context and that showed the correct execution of the commands (with a duration of 2 min and 20 s). The user was given the controllers only to identify the placements of the buttons, as they were not connected to the video.

2.2. The Experimental Design

The study followed a between-participant experimental design. Two variables related to tutorial design are manipulated: contextualization (contextualized vs. uncontextualized) and interactivity (interactive VR vs. non-interactive). From the combination of the abovementioned factors, we obtain the three experimental conditions illustrated in Figure 5 that refer to the three tutorials described in the previous section: No context (N), Context (C), and Video (V) tutorials.

2.3. Self-Report Data

A social-demographic questionnaire was devised to collect background data (e.g., profession, education level) and information regarding people previous experience with VR and training in flood emergencies.

To evaluate the training effectiveness in facilitating learning, participants' knowledge of flood emergencies was assessed through a questionnaire administered at three-time points: before the virtual training (T1), immediately after (T2), and 15 days post virtual training (T3). The questionnaire covered conceptual and practical learning aspects [23]) and was developed ad hoc, including two open questions on conceptual learning (e.g., "What are the main indicators of flood warning status?") and five open questions on practical learning (e.g., "what are the correct behaviors to adopt during an outdoor disaster flood?"). The scores were calculated for a total of 30 points, based on a scoring scheme approved by two independent judges. Moreover, at the time-tree points, data on perceived preparedness (3 items adapted from Wisniewski and colleagues [38]) and attitudes towards flooding emergencies (2 items adapted from Nofal and colleagues [39]) were collected (7-point Likert scale).

Additionally, a series of other data related to the immersive virtual reality experience was collected. The learnability of virtual simulation commands was assessed with 7 items: 3 adapted from the command subscale of the Player Experience of Need Satisfaction (PENS) scale [36–40] and 4 created ad hoc to understand whether they needed more information, training, and external help to understand command functionality [41] and how quickly they learned these commands (7-point Likert scale).

Cognitive load was measured through an adapted version of the Multidimensional Cognitive Load Scale for Virtual Environments (MCLSVE) by Andersen and Makransky [42] that allowed the investigation of intrinsic load (3 items), germane load (4 items), and extraneous load subdimensions related to the instructions (3 items), the interaction with the environment (4 items) and its complexity (4 items) with a 7-point Likert scale. User experience was evaluated by the User Experience Questionnaire (UEQ) [43]. It consists of 26 items composed of seven dimensions related to the pragmatic and hedonic qualities of virtual experience. The items have the form of a semantic differential (i.e., each item is represented by two terms with opposite meanings placed at the extremes of a 7-point scale). Moreover, an adapted version of the Presence Questionnaire (PQ) developed by Witmer and colleagues was administered to assess the sense of presence [44]. It comprised 27 items (2 items about haptic feedback were removed).

The employed questionnaires, which were adapted to the specific context from their standardized version and translated into Italian for data collection purposes, underwent reliability assessment using Cronbach's alpha. The obtained results have been included in the Appendix A (Tables A1 and A2).

2.4. Behavioral Data

The users' behaviors during the experience were recorded through a tracking script embedded in the software. The program manager script divided the experience into 5 phases: tutorial, searching for danger indicators, moving to the breach zone, embankment breach and escaping, and the final phase (including the call choice). Scripts recorded the exact moment that each phase began and recorded the main events and the moment they occurred (based on seconds elapsed from the start of the experience). Specifically, the following data were recorded: execution times of the different sections and interactions performed, the selection of each danger indicator, and the location chosen by the user to escape.

In the last phase, if an incorrect target was chosen, and a new attempt was made, the moment the simulation restarted from the embankment breaking was recorded; if the correct target was chosen, the moment the user calls home or emergency services was recorded. In addition, the execution times of the command test were recorded, which allowed us to highlight the effectiveness of the different types of tutorials once they were completed.

2.5. Procedure

On the evaluation day, each participant was given an information note and an informed consent form, which had to be read, understood, and signed before proceeding with the experimental session. The experimental session started with filling out a socio-demographic

questionnaire and a questionnaire concerning the assessment of basic knowledge in the field of flooding. Then, the participant was shown a video through the 360 viewer that introduced the material on fluvial emergencies necessary to carry out the Safer Water simulation. During the familiarization phase of Safer Water, researchers provided participants with one of the different tutorials. Moreover, a short test of learned commands was performed at the end of this phase to ensure participants' understanding of the whole control system. Subsequently, the designed immersive virtual reality experience began. At the end of the immersive virtual reality experience, the participant filled out a series of questionnaires assessing the learnability of the controls, knowledge learned, user experience, sense of presence, and cognitive load. All questionnaires were administered through the use of the Qualtrics platform (https://www.qualtrics.com/, accessed on 14 September 2023).

The total duration of the study was about one hour. The experiment has been approved by the local Ethical Committee. The steps described are synthesized in the figure below (Figure 6).

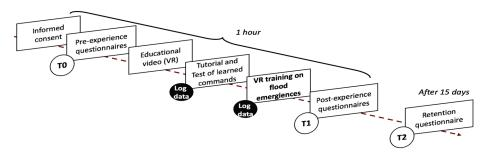


Figure 6. Graphic representation of the study procedure.

2.6. Participants

The study included 93 participants (n = 31 for each group; F = 44), aged between 18 and 30 years (M age = 24.39, SD = 3.03). The recruitment criteria required participants to be right-handed, as the virtual environment used in the experiment was designed for right-handed users. The age range was also limited to 18–30 years (emerging adulthood; [45]) to control the effect of cohort affiliation on the collected data. In addition, participants were not required to have experienced a flood, worked in the civil defense or fire department, or participated in training events related to river emergencies. Furthermore, participants with prior experience in flood-related emergencies were excluded due to sensitivity. Additionally, we did not involve users already familiar with HMDs to assess the learnability of the experience commands. This criterion was important to ensure that the virtual experience was usable and effective, even for first-time users. The data were collected to balance the gender distribution in different experimental conditions. Furthermore, homogeneity was verified across the three groups regarding prior knowledge of floods and frequency of video game use after the data collection. Participants were volunteers recruited by word of mouth and by posting flyers at various university premises.

3. Results

The following are the analyses and results of the self-report and behavioral data collected. A series of Shapiro–Wilk tests were conducted to check the normality assumption in the data. The tests showed a non-normal distribution, so nonparametric analyses were performed.

3.1. Subjective and Objective Learnability

To assess the effects of manipulating the two independent variables (interactivity and contextualization) on command learnability, comparisons were conducted concerning user performance on the command test and responses from the perceived learnability questionnaire. M(N) = 5.60 s, SD(N) = 5.69 s, Mdn(N) = 3.60 s). Both types of tutorials appear to be effective; in fact, the median number of errors is <1 for both (M(C) = 0.52; MdnC = 0; M(N) = 0.19; Mdn(N) = 0). Nevertheless, a significant difference emerges (W = 353.5, p = 0.028) in favor of the N condition (M(N) = 0.19, Mdn(N) = 0) compared to the C one (M(C) = 0.52, MdnC = 0). Regarding the learnability perceived by the participants, no significant differences emerged (W = 599, p = 0.10). In both conditions, high scores were given to familiarization with the commands (M(C) = 5.47, SD(C) = 0.81, Mdn(C) = 5.57; M(N) = 5.79, SD(N) = 1.05, Mdn(N) = 6.14).

Effect of interaction. A comparison was made between the performance inherent in the command test in the familiarization condition with (C) and without (V) interaction with the environment through Mann–Whitney tests (BH correction). Regarding performance, it was found that in condition E (M(V) = 5.18 s; Mdn(V) = 5.61), participants took longer to perform the test than in condition C (M(C) = 4.83 s; Mdn(C) = 3.17) (W = 747, p < 0.001). Despite the overall number of errors made being close to zero, the two tutorials did not appear to be equally effective in preventing errors during the test (W = 648, p = 0.012). In fact, the median number of errors is <1 in condition C (M(C) = 0.52; Mdn(C) = 0), whereas in condition V, it is =1 (M(V) = 1.74; Mdn(V) = 1). The overall perceived learnability score also showed a significant difference in favor of the Context tutorial compared to the Video one (M(V) = 4.89, Mdn(V) = 4.86, M(C) = 5.47, Mdn(C) = 5.57, W = 327.5, p = 0.032). In particular, learning the commands was perceived as less easy (W = 335.5, p = 0.035), and the need for practice to familiarize oneself with the commands was also perceived as greater (W = 287, p = 0.006) in condition V than in condition C.

3.2. Learning about Flood Emergencies

The graph below (Figure 7) represents the percentage scores on the learning questionnaire on flood emergencies in the three experimental conditions. In general, it can be seen that in all conditions, the training had a positive impact on the flood-related knowledge possessed by the participants prior to participating in the study, although after a period of 15 days, the percentage score shows a slight decline.

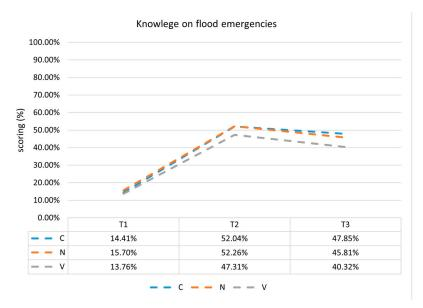
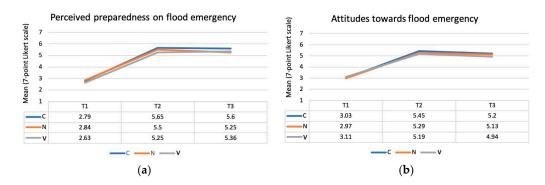


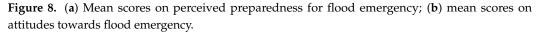
Figure 7. Percentage scores on the learning questionnaire on flood emergencies in the three experimental conditions.

To assess differences between conditions in the acquired knowledge on educational contents, the deltas of the scores obtained between T1 and T2, between T2 and T3, and between T3 and T1 were calculated. Then, a series of Kruskal-Wallis tests were performed to compare the learning differences of T2–T1, T3–T2, and T3–T1 between the three experimental conditions. The results showed no significant differences ($\chi^2 = 1.66$, p = 0.43) between the three experimental conditions concerning the increase in knowledge after the training (T2–T1). A similar result ($\chi^2 = 0.74$, p = 0.70) was obtained about the level of knowledge maintained 15 days after the training (T3-T2). In contrast, with regard to the difference between knowledge measured after 15 days and before the training (T3-T1), the results of the analyses showed a statistically significant difference between the conditions (χ^2 = 6.53, *p* = 0.04). Consequently, a series of post hoc Wilcoxon tests for paired samples (with BH correction [46]) were conducted to further the analysis. These showed that participants who had completed the Context tutorial (M(C) = 10.03, SD(C) = 3.31, Mdn(C) = 10) achieved better actual learning than those who had used the Video tutorial $(M(V) = 7.97, SD(V) = 3.57, MdnV(V) = 8; \chi^2 = 6.53, p = 0.048)$. Descriptive data on percentages highlighted that participants who used the Context tutorial increased their total knowledge score by a percentage of 33.44%. In comparison, those who used the Video tutorial increased their knowledge by 26.56%.

3.3. Perceived Preparedness and Attitudes towards Flood Emergencies

The graphs below (Figure 8a,b) represent the mean scores on the perceived preparedness and attitudes towards flood emergencies questionnaire in the three experimental conditions. In general, it can be seen that the training increases the perceived preparedness and attitudes towards flood emergencies.





As in this case, deltas were calculated to investigate if there were differences in time between experimental conditions. A series of Kruskall–Wallis tests showed no statistically significant differences between the conditions.

3.4. Cognitive Load and Sense of Presence

To assess the effects of manipulating the two independent variables (interaction and contextualization) on cognitive load, comparisons were conducted concerning the intrinsic, extraneous, and germane load (MCLSVE); (Table 1).

Effect of context. We compared the C condition with the N condition through a series of Mann–Whitney tests (BH correction). With regard to the intrinsic load, there were no significant differences (W = 435.5, p = 0.77) related to the contextualization. The same results emerged for extraneous load (W = 502, p = 0.33) and for germane load (W = 333, p = 0.06).

Dimension	Group	Μ	SD	Mdn
Intrinsic load	С	3.05	1.17	3
	Ν	2.88	1.02	3
	V	2.99	1.16	3
Extraneous load	С	1.80	0.66	1.83
	Ν	1.83	0.56	1.94
	V	2.07	0.91	1.94
Germane load	С	6.35	0.83	6.25
	Ν	6.00	0.60	6.00
	V	6.10	0.54	6.00

Table 1. Medians, means, and standard deviations of the cognitive load questionnaire in the three different experimental conditions C, N, and V.

Effect of interaction. We compared condition C with condition V through a series of Mann–Whitney tests (BH correction). With regard to the intrinsic load, there were no significant differences related to the level of interaction (W = 460, p = 0.77). The same results emerged for extraneous load (W = 549, p = 0.33). On the other hand, participants who had the possibility to interact with the virtual environment during the tutorial reported a greater germane load than participants who learned commands outside of the virtual environment (W = 269, p = 0.050).

The same analyses were also conducted for the sense of presence (PQ); (Table 2). Mann–Whitney tests revealed the absence of an effect related to the interaction context (C vs. N) or interaction (C vs. V) during the familiarization phase on the sense of presence linked to the virtual experience as shown in Table below.

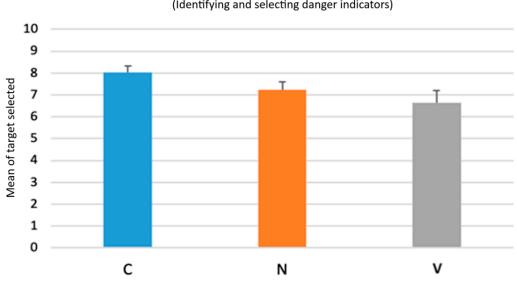
SD Dimension Group Μ Mdn 4.74 0.83 4.64 С Ν 4.67 0.96 4.64 Involvement V 4.70 0.82 4.73 С 5.46 0.76 5.38 Adaptation/Immersion Ν 5.52 0.88 5.75 V 5.24 0.88 5.25 С 5.36 0.92 5.80 Sensory Fidelity Ν 5.19 0.94 5.60 V 5.60 0.80 5.40С 5.39 1.04 5.67 Ν Interface Quality 5.24 0.85 5.33 V 5.15 0.94 5.33

Table 2. Medians, means, and standard deviations of the presence questionnaire in the three different experimental conditions C, N, and V.

3.5. Performance

As regards the first phase of the training, namely identifying and selecting of danger indicators, behavioral data relating to the number of targets selected were collected (maximum score 10/10). A Kruskal–Wallis test was conducted to assess differences among the various conditions in identifying and selecting danger indicators. The results did not show statistically significant differences between the conditions ($\chi^2 = 3.19$, p = 0.20). It is highlighted that the number of indicators selected is high in the C condition (M(C) = 8.03, SD(C) = 0.29), N condition (M(N) = 7.23, SD(N) = 0.38), and V condition (M(V) = 6.65, SD(V) = 0.54); (Figure 9).

12 of 18



Performance Phase 1 (Identifying and selecting danger indicators)

Figure 9. Means and standard deviations of the danger indicators selected during the first phase of virtual experience in the different experimental conditions C, N, and V.

Furthermore, a comparison between the conditions was conducted to assess if there were differences in reaching a safe location while avoiding hazardous areas. The Kruskal–Wallis test showed no difference ($\chi^2 = 0.52$, p = 0.77). Indeed, users did not make a high number of incorrect attempts before reaching a safe location with C (M(C) = 1.54, SD(C) = 0.26), N (M(N) = 1.45, SD(N) = 0.23) and V (M(V) = 1.39, SD(V) = 0.29); (Figure 10) trainings.

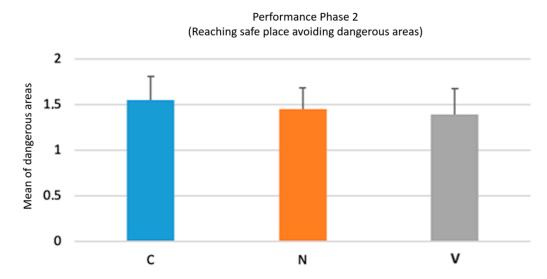


Figure 10. Means and standard deviations of the dangerous areas selected during the second phase of virtual experience in the different experimental conditions C, N, and V.

3.6. User Experience

Regarding the user's experience with immersive virtual training, participants were asked to express their opinions through a UEQ. Participants in all three groups rated the experience positively in each of the five dimensions evaluated (i.e., attractiveness, perspicuity, novelty, stimulation, dependability, and efficiency), as shown in Figure 11.



13 of 18

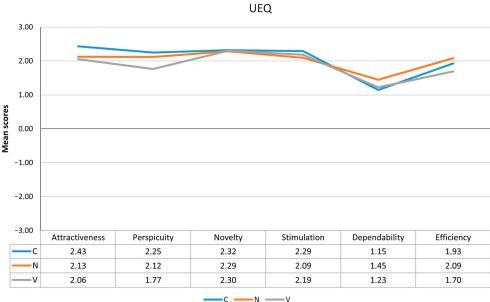


Figure 11. UEQ results in the different experimental conditions C, N, and V.

4. Discussion

The purpose of the present study was to evaluate the effectiveness of the VR simulation "Safer Water" for river flood emergencies, comparing three tutorials differing in their level of contextualization and interaction.

The results highlighted that participants in all groups improved their short-term level of knowledge both related to factual contents, i.e., the information related to the signals of an upcoming flood, and to the behavioral ones, that is, the behaviors to be undertaken when the emergency outbreaks. Notably, this improvement is also retained 15 days after the experience, thereby suggesting the long-term value of the experience. While the shortand long-term knowledge improvement emerged in all three groups, the participants using the Context tutorial showed a higher retention rate as compared to the Video tutorial group. This finding possibly suggests a facilitation effect due to the fact that participants in the Context tutorial group were already familiar with both the environment and the commands and could focus more on the information delivered during the experience. The different tutorials also had an impact on the type of cognitive load experienced by participants. While no differences between the experimental conditions emerged for the level of both the intrinsic and extraneous load, participants who trained using the Context tutorial reported higher scores in germane load, which facilitates learning [31,32]. Besides showing the effectiveness of the IVR experience, this finding also provides indications for the design of future IVR environments that are meant to boost the learning process, thereby extending previous research that had neglected the familiarization phase [36].

Furthermore, regardless of the tutorial type, the experience helped the users to build awareness about the flood risk and to gain an adequate perceived preparation against these kinds of emergencies. Both aspects are crucial to effectively convey the idea of the concrete danger that is linked to the events that occur during emergencies [47,48] and to make the citizen more aware of the environment around them. Moreover, the extent to which citizens perceive themselves prepared is of paramount importance, as it promotes the prompt adoption of correct behaviors when the emergency occurs. In this perspective, virtual reality can be seen as a sustainable and persuasive medium that can clearly show the cause–effect link of given behaviors, thereby raising users' consciousness [49].

Notably, users reported that they solved the tasks easily and that they felt in control of the environment, thereby indicating that the level of usability was satisfactory and did not interfere with the learning process. The behavioral data highlighted how the users in all groups were able to identify an alert situation; in fact, they identified the majority of the danger indicators. However, it is worth mentioning that users were not always able to take shelter on the first attempt. This may be due to the fact that this situation involved a higher level of emotional arousal because of the sudden embankment break from which the users had to escape [10]. Additionally, it emphasizes the importance of having the opportunity to practice life-saving behaviors in relatively low-stress conditions until they are fully internalized. The evaluation of hedonic qualities that have been reported in the UX questionnaire showed how the simulation has been experienced positively; in fact, participants in all groups found it innovative, creative, interesting, and motivating. Additionally, from users' opinions emerged high levels of sense of presence in terms of sensory fidelity and interface quality, but realism and immersion have also been reported. The Safer Water experience was designed and implemented to be easily accessible even for naive users, including individuals with limited digital literacy and with little knowledge about floods. While the user plays the role of a Civil Protection volunteer, the simulation is not meant to burden them with the tasks and responsibilities related to rescuing other individuals. As such, the unfolding of the events is purposefully kept rather simple, e.g., there is no logistic coordination involved, to allow the user to focus on the contents to be learned. The positive outcomes of the evaluation also endorse the effectiveness of the codesign approach adopted for designing and implementing the experience [35]. This finding indicates that these kinds of experiences should be planned and designed with the joint contribution of experts from various disciplines, including psychology, HCI, hydrology, hydraulics, and the continuous involvement of stakeholders, e.g., civil protection. In particular, while simulations hold potential, they may not fully replicate the complexity of real-world scenarios [50]. Safer Water is tailored for training citizens in recognizing potential risks and ensuring their safety. It is not geared towards security and rescue personnel, but instead emphasizes crucial aspects for citizen preparedness and attitudes toward floods, without causing sensory and cognitive overload [26].

Despite being insightful, the present work has some limitations that need to be acknowledged. Firstly, in the current version, "Safer Water" fully unfolds outdoors, thereby failing to address the behaviors to be undertaken when a flood emergency outbreaks and citizens are indoors. Future studies should investigate this aspect, designing virtual simulations that help citizens adopt safe behaviors during a flood emergency, even inside their homes. A further methodological limitation pertains to the fact that the retention questionnaire was administered only once, two weeks after the experience, thereby failing to assess the extent to which participants could remember the correct information after a longer period of time, e.g., after six months from the experience.

Moreover, the sample involved citizens who were actually dwelling in areas at risk of floods, but they were all young adults. While this led to homogenous data, it also leaves unanswered questions regarding the effectiveness of the IVR experience for citizens with a wider age-span. Therefore, future studies should be conducted to investigate the effectiveness of "Safer Water", also with older adults and adolescents. Indeed, the Safer Water experience is meant to be used by municipal administration in high-risk areas in the context of prevention and awareness campaigns as a support tool for the operators. As such, it is supposed to address all the citizens living in hydrogeological risk areas, regardless of their digital skills, in the perspective of social, economic, and environmental sustainability. Furthermore, simulation can offer a valuable contribution to school educational programs for students aged 13 and older (https://www.oculus.com/safety-center/, accessed on 14 September 2023) by raising awareness and providing the opportunity to practice correct behavior.

Safer Water scenarios were partially based on a river area in northern Italy known to be subject to frequent floods. However, these scenarios are flexible and can be transposed to comparable areas with akin topographical and geographical traits, with adjustments tailored to specific needs. This includes consideration for cultural aspects such as language and designated emergency contact numbers. Taken together, our findings support the value of VR technology for creating engaging and sustainable training experiences that enable the "learning-by-doing" in risk-free conditions, thereby maximizing the likelihood of content retention. Moreover, the present work contributes by providing important indications on the design of tutorials for making users familiar with the environment in an effortless way and on ensuring a proficient and mindful subsequent interaction with the experience that will allow them to fully focus on the contents.

5. Conclusions

The present work reports the evaluation of a VR simulation for training users on how to promptly recognize and react in case of river flood emergencies. "Safer Water" is an immersive virtual reality experience aimed at improving the quality of life of citizens living close to watercourses or in areas at risk of flooding while concurrently promoting environmental and social sustainability. The immersive simulation proposed is realized through an interactive design process which, thanks to co-design activities with several experts, has made it possible to build an effective training approach to support river emergencies. The final version of the immersive training provides useful conceptual and practical knowledge to users in the event of an embankment breakdown with subsequent flooding in order to support citizens' adaptive coping strategies. Indeed, it allows to increase people's awareness and preparedness. Given the high number of cities situated along watercourses and the increasing frequency of extreme weather events, it is of paramount importance to make a thorough educational effort to raise awareness not only about the risks related to river flood, but also for educating citizens to react promptly and appropriately. As also shown by the present VR technology is a valuable tool to provide effective and safe training environments that can be made available to a wide audience, as it relies on experiential learning rather than textual contents.

Author Contributions: Conceptualization, L.G.; Methodology, A.B., E.Z., L.P., V.O., P.P., A.S. and L.G.; Software, L.P.; Formal analysis, A.B. and V.O.; Investigation, A.B. and E.Z.; Data curation, E.Z. and P.P.; Writing—original draft, A.B., E.Z., L.P. and V.O.; Supervision, A.S., M.F. and L.G. All authors have read and agreed to the published version of the manuscript.

Funding: This research was partially funded by the "Piano Operativo Ambiente FSC 2014–2020", within the project "Misure di prevenzione tese a supportare ed ottimizzare la pianificazione di gestione, la programmazione e realizzazione degli interventi di cui al Piano di Gestione del Rischio Alluvioni"—intervention "Creazione di ambienti virtuali 3D mediante tecniche di realtà aumentata funzionali alla diffusione delle conoscenze in materia di gestione del rischio alluvioni e diffusione sul territorio delle tecnologie sviluppate" (ID code: F34J16000000001).

Institutional Review Board Statement: The study was conducted in accordance with the Declaration of Helsinki and approved by the Institutional Ethics Committee of Human Inspired Technology research centre, University of Padova (Protocol 2022_163).

Informed Consent Statement: Informed consent was obtained from all participants involved in the study.

Data Availability Statement: The data are not publicly available due to ethical reasons.

Conflicts of Interest: The authors declare no conflict of interest.

Appendix A

Table A1. Questionnaires' reliability (Cronbach's alpha).

Questionnaires and Dimensions	Cronbach's Alpha	
Learnability Questionnaire (7 items, adapted)	0.861	
MCLSVE (18 items, adapted)	0.803	
- Intrinsic load (3 items)	0.699	
- Extraneous load—Instructions (3 items)	0.832	
- Extraneous load—Interaction (4 items)	0.812	
- Extraneous load—Complexity (4 items)	0.857	
- Germane load (4 items)	0.882	
Presence Questionnaire (27 items, adapted)	0.907	
- Involvement (11 items)	0.858	
- Adaptation/Immersion (8 items)	0.818	
- Sensory fidelity (5 items)	0.745	
- Interface quality (3 items)	0.341 *	

* Cronbach's alpha for interface quality is consistent with the results obtained in the original questionnaire by Witmer and colleagues.

To evaluate the user experience, the validated Italian version of the User Experience Questionnaire was used in the research; therefore, the Cronbach's alpha was not calculated [51].

Table A2. Reliability of the ad hoc questionnaire on participant's knowledge of flood emergencies (Cronbach's alpha coefficient) at the three times it was administered.

Questionnaire	Cronbach's Alpha
Knowledge of flood emergencies (7 items)	
- t1	0.735
- t2	0.645
- t3	0.604

References

- 1. Goswami, K.B.; Bisht, P.S. The role of water resources in socio-economic development. *Int. J. Res. Appl. Sci. Eng. Technol.* 2017, 5, 1669–1674.
- 2. Field, C.B. (Ed.) Managing the Risks of Extreme Events and Disasters to Advance Climate Change Adaptation: Special Report of the Intergovernmental Panel on Climate Change; Cambridge University Press: Cambridge, UK, 2012.
- Bianchi, C.; Salvati, P. Rapporto Periodico sul Rischio Posto alla Popolazione Italiana da Frane e Inondazioni. Istituto di Ricerca per la Protezione Idrogeologica (IRPI). Consiglio Nazionale delle Ricerche (CNR). Available online: polaris.irpi.cnr.it (accessed on 14 September 2023).
- 4. Balbi, S.; Giupponi, C.; Gain, A.; Mojtahed, V.; Gallina, V.; Torresan, S.; Marcomini, A. A Conceptual Framework for Comprehensive Assessment of Risk Prevention Measures: The Kulturisk Framework (KR-FWK); SSRN: Rochester, NY, USA, 2012.
- Benvegnù, G.; Furlan, M.; Orso, V.; Gamberini, L. The Role of Virtual Spaces and Interactivity in Emergency Training. In Proceedings of the 32nd European Conference on Cognitive Ergonomics, Siena, Italy, 26–29 April 2021; pp. 1–5.
- Freina, L.; Ott, M. A literature review on immersive virtual reality in education: State of the art and perspectives. In Proceedings of the International Scientific Conference e-Learning and Software for Education, Bucharest, Romania, 25–26 April 2015; Volume 1, pp. 133–141.
- Sastre-Merino, S.; Nuñez, J.L.M.; Pablo-Lerchundi, I.; Nufiez-del-Rio, C. Training STEAM educators in the COVID-19 emergency situation: Redesigning teaching. In Proceedings of the 2020 Sixth International Conference on e-Learning (econf), Sakheer, Bahrain, 6–7 December 2020; IEEE: Piscataway, NJ, USA; pp. 72–75.
- 8. LaValle, S.M. Virtual Reality; Cambridge University Press: Cambridge, UK, 2017.

- 9. Çakıroğlu, Ü.; Gökoglu, S. Development of fire safety behavioral skills via virtual reality. *Comput. Educ.* 2019, 133, 56–68. [CrossRef]
- Chittaro, L.; Buttussi, F. Assessing Knowledge Retention of an Immersive Serious Game vs. a Traditional Education Method in Aviation Safety. *IEEE Trans. Vis. Comput.* 2015, 21, 529–538. [CrossRef] [PubMed]
- 11. Tarnanas, I.; Manos, G.C. Using virtual reality to teach special populations how to cope in crisis: The case of a virtual earthquake. *Stud. Health Technol. Inform.* **2001**, *81*, 495–501.
- 12. Li, C.; Liang, W.; Quigley, C.; Zhao, Y.; Yu, L. Earthquake Safety Training through Virtual Drills. *IEEE Trans. Vis. Comput.* 2017, 23, 1275–1284. [CrossRef]
- Benvegnù, G.; Furlan, M.; Spagnolli, A.; Gamberini, L. Emergency fire training in virtual environments: Effect of immersion and interaction. In Proceedings of the Oral Presentation at 19th Congress of European Association of Work and Organizational Psychology (EAWOP), Turin, Italy, 29 May–1 June 2019.
- Kinateder, M.; Ronchi, E.; Nilsson, D.; Kobes, M.; Müller, M.; Pauli, P.; Mühlberger, A. Virtual reality for fire evacuation research. In Proceedings of the 2014 Federated Conference on Computer Science and Information Systems, Warsaw, Poland, 7–10 September 2014; Volume 2, pp. 313–321.
- 15. Shendarkar, A.; Vasudevan, K.; Lee, S.; Son, Y.J. Crowd simulation for emergency response using BDI agents based on immersive virtual reality. *Simul. Model. Pract.* **2008**, *16*, 1415–1429. [CrossRef]
- Ke, P.; Keng, K.N.; Jiang, S.; Cai, S.; Rong, Z.; Zhu, K. Embodied weather: Promoting public understanding of extreme weather through immersive multi-sensory virtual reality. In Proceedings of the VRCAI 2019: 17th ACM SIGGRAPH International Conference on Virtual-Reality Continuum and Its Applications in Industry, Brisbane, QLD, Australia, 14–16 November 2019; pp. 1–2.
- 17. D'Amico, A.; Bernardini, G.; Lovreglio, R.; Quagliarini, E. A Non-Immersive Virtual Reality Serious Game Application for Flood Safety Training. *Int. J. Disaster Risk Reduct.* 2023, *96*, 103940. [CrossRef]
- 18. Mol, J.M.; Botzen, W.W.; Blasch, J.E. After the virtual flood: Risk perceptions and flood preparedness after virtual reality risk communication. *Judgm. Decis. Mak.* 2022, *17*, 189–214. [CrossRef]
- 19. Fujimi, T.; Fujimura, K. Testing public interventions for flash flood evacuation through environmental and social cues: The merit of virtual reality experiments. *Int. J. Disaster Risk Reduct.* **2020**, *50*, 101690. [CrossRef]
- 20. Mikropoulos, T.A.; Natsis, A. Educational virtual environments: A ten-year review of empirical research (1999–2009). *Comput. Educ.* **2011**, *56*, 769–780. [CrossRef]
- Slater, M.; Linakis, V.; Usoh, M.; Kooper, R. Immersion, presence and performance in virtual environments: An experiment with tri-dimensional chess. In Proceedings of the ACM Symposium on Virtual Reality Software and Technology, Hong Kong, China, 1–4 July 1996; pp. 163–172.
- 22. Slater, M. A note on presence terminology. Presence Connect 2003, 3, 1-5.
- Morélot, S.; Garrigou, A.; Dedieu, J.; N'Kaoua, B. Virtual reality for fire safety training: Influence of immersion and sense of presence on conceptual and procedural acquisition. *Comput. Educ.* 2021, 166, 104145. [CrossRef]
- Checa, D.; Bustillo, A. A review of immersive virtual reality serious games to enhance learning and training. *Multimed. Tools Appl.* 2020, 79, 5501–5527. [CrossRef]
- 25. Makransky, G.; Terkildsen, T.S.; Mayer, R.E. Adding immersive virtual reality to a science lab simulation causes more presence but less learning. *Learn. Instr.* **2019**, *60*, 225–236. [CrossRef]
- 26. Han, J.; Zheng, Q.; Ding, Y. Lost in virtual reality? Cognitive load in high immersive VR environments. J. Adv. Inf. Technol. 2021, 12, 302–310. [CrossRef]
- 27. Meyer, O.A.; Omdahl, M.K.; Makransky, G. Investigating the effect of pre-training when learning through immersive virtual reality and video: A media and methods experiment. *Comput. Educ.* **2019**, *140*, 103603. [CrossRef]
- Miguel-Alonso, I.; Rodriguez-Garcia, B.; Checa, D.; Bustillo, A. Countering the Novelty Effect: A Tutorial for Immersive Virtual Reality Learning Environments. *Appl. Sci.* 2023, 13, 593. [CrossRef]
- 29. Huang, M.H. Designing website attributes to induce experiential encounters. Comput. Hum. Behav. 2003, 19, 425–442. [CrossRef]
- Koch, M.; von Luck, K.; Schwarzer, J.; Draheim, S. The novelty effect in large display deployments-Experiences and lessons-Learned for evaluating prototypes. In Proceedings of the 16th European conference on computer-supported cooperative work-Exploratory papers. European Society for Socially Embedded Technologies (EUSSET), Nancy, France, 4–8 June 2018.
- 31. Sweller, J.; Ayres, P.; Kalyuga, S. Cognitive Load Theory; Springer: New York, NY, USA, 2011.
- 32. Albus, P.; Vogt, A.; Seufert, T. Signaling in virtual reality influences learning outcome and cognitive load. *Comput. Educ.* **2021**, *166*, 104154. [CrossRef]
- Ho, J.C. Practice in reality for virtual reality games: Making players familiar and confident with a game. In Proceedings of the Human-Computer Interaction-INTERACT 2017: 16th IFIP TC 13 International Conference, Mumbai, India, 25–29 September 2017; Proceedings, Part II 16. pp. 147–162.
- Liu, D.; Dede, C.; Huang, R.; Richards, J. (Eds.) Virtual, Augmented, and Mixed Realities in Education; Springer: Singapore, 2017; pp. 105–130.
- Gamberini, L.; Bettelli, A.; Benvegnù, G.; Orso, V.; Spagnolli, A.; Ferri, M. Designing "Safer Water." A Virtual Reality Tool for the Safety and the Psychological Well-Being of Citizens Exposed to the Risk of Natural Disasters. *Front. Psychol.* 2021, 12, 674171. [CrossRef] [PubMed]

- 36. Kao, D.; Magana, A.J.; Mousas, C. *Evaluating Tutorial-Based Instructions for Controllers in Virtual Reality Games*; ACM on Human-Computer Interaction: New York, NY, USA, 2021; Volume 5, CHI PLAY, pp. 1–28.
- Bozgeyikli, E.; Raij, A.; Katkoori, S.; Dubey, R. Point & teleport locomotion technique for virtual reality. In Proceedings of the 2016 Annual Symposium on Computer-Human Interaction in Play, Austin, TX, USA, 16–19 October 2016; pp. 205–216.
- Wisniewski, R.; Dennik-Champion, G.; Peltier, J.W. Emergency Preparedness Competencies. J. Nurs. Adm. 2004, 34, 475–480. [CrossRef] [PubMed]
- Nofal, A.; Alfayyad, I.; Khan, A.; Al Aseri, Z.; Abu-Shaheen, A. Knowledge, attitudes, and practices of emergency department staff towards disaster and emergency preparedness at tertiary health care hospital in central Saudi Arabia. *Saudi Med. J.* 2018, 39, 1123. [CrossRef] [PubMed]
- 40. Ryan, R.M.; Rigby, C.S.; Przybylski, A. The Motivational Pull of Video Games: A Self-Determination Theory Approach. *Motiv. Emot.* **2006**, *30*, 344–360. [CrossRef]
- 41. Linja-aho, M. Creating a framework for improving the learnability of a complex system. Hum. Technol. 2006, 2, 202–224. [CrossRef]
- 42. Andersen, M.S.; Makransky, G. The validation and further development of a multidimensional cognitive load scale for virtual environments. *J. Comput Assist. Learn.* **2021**, *37*, 183–196. [CrossRef]
- Hassenzahl, M. The effect of perceived hedonic quality on product appealingness. Int. J. Hum. Comput. Interact. 2001, 13, 481–499. [CrossRef]
- 44. Witmer, B.G.; Jerome, C.J.; Singer, M.J. The factor structure of the presence questionnaire. *Presence Teleoper. Virtual Environ.* 2005, 14, 298–312. [CrossRef]
- 45. Arnett, J.J. Emerging adulthood: A theory of development from the late teens through the twenties. *Am. Psychol.* **2000**, *55*, 469–480. [CrossRef]
- 46. Benjamini, Y.; Hochberg, Y. Controlling the false discovery rate: A practical and powerful approach to multiple testing. *J. R. Stat. Soc. B Stat.* **1995**, *57*, 289–300. [CrossRef]
- Chittaro, L.; Buttussi, F.; Zangrando, N. Desktop virtual reality for emergency preparedness: User evaluation of an aircraft ditching experience under different fear arousal conditions. In Proceedings of the 20th ACM symposium on virtual reality software and technology, Edinburgh, Scotland, 11–13 November 2014; pp. 141–150.
- 48. Rogers, R.W. A protection motivation theory of fear appeals and attitude change. J. Psychol. 1975, 91, 93–114. [CrossRef]
- 49. Fogg, B.J. Persuasive technology: Using computers to change what we think and do. *Ubiquity* **2002**, *2*, 5. [CrossRef]
- 50. Lu, C.M.; Wu, P.L.; Cheng, Y.M.; Lou, S.J. Effects on Patterns of Learning-support Design in Immersive Virtual Reality System. J. Inf. Hiding Multimed. Signal Process. **2018**, *9*, 1305–1317.
- Laugwitz, B.; Held, T.; Schrepp, M. Construction and evaluation of a user experience questionnaire. In Proceedings of the HCI and Usability for Education and Work: 4th Symposium of the Workgroup Human-Computer Interaction and Usability Engineering of the Austrian Computer Society, USAB 2008, Graz, Austria, 20–21 November 2008; Proceedings 4. pp. 63–76.

Disclaimer/Publisher's Note: The statements, opinions and data contained in all publications are solely those of the individual author(s) and contributor(s) and not of MDPI and/or the editor(s). MDPI and/or the editor(s) disclaim responsibility for any injury to people or property resulting from any ideas, methods, instructions or products referred to in the content.