## Remote Sensing

ISSN 2072-4292

www.mdpi.com/journal/remotesensing

Supplementary Information

## Mapping Coral Reef Resilience Indicators Using Field and Remotely Sensed Data. *Remote Sensing* 2013, 5, 1311-1334

Anders Knudby 1,\*, Stacy Jupiter 2, Chris Roelfsema 3, Mitchell Lyons 3 and Stuart Phinn 3

- Department of Geography, Simon Fraser University, 8888 University Drive, Burnaby, BC, V5A 1S6, Canada
- <sup>2</sup> Wildlife Conservation Society, 11 Ma'afu St, Fiji Country Program, Suva, Fiji; E-Mail: sjupiter@wcs.org
- School of Geography, Planning and Environmental Management, University of Queensland, Brisbane, QLD 4072, Australia; E-Mails: c.roelfsema@uq.edu.au (C.R.); m.lyons@uq.edu.au (M.L.); s.phinn@uq.edu.au (S.P.)
- \* Author to whom correspondence should be addressed; E-Mail: aknudby@sfu.ca; Tel.: +1-778-782-3876.

This supplementary supports the main text with following Figures S1-S3:

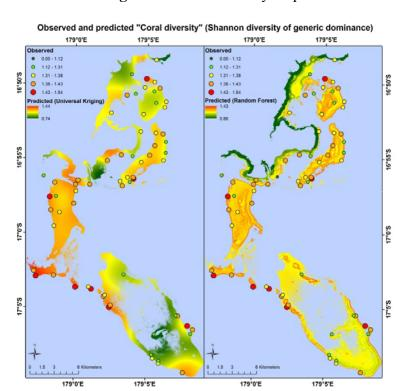


Figure 1. Coral Diversity map.

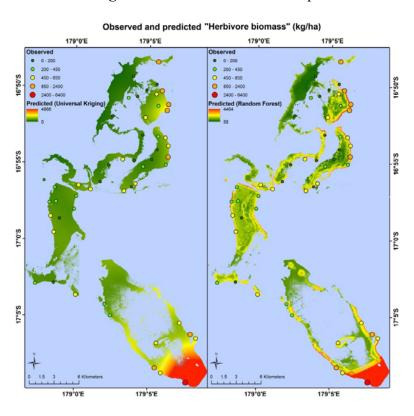
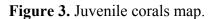
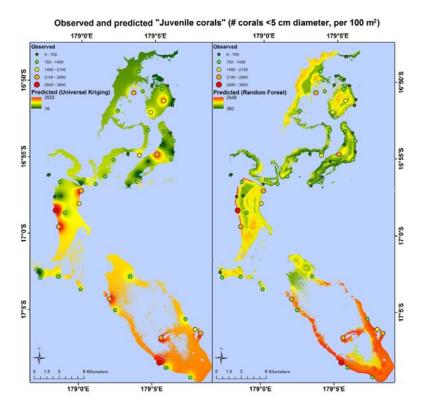


Figure 2. Herbivore Biomass map.





© 2013 by the authors; licensee MDPI, Basel, Switzerland. This article is an open access article distributed under the terms and conditions of the Creative Commons Attribution license (http://creativecommons.org/licenses/by/3.0/).