



Article

# The Texas Historical Markers Program: Racial and Ethnic Narratives

Yusik Choi 10 and Alberto Giordano 2,\*

- <sup>1</sup> Independent Researcher, Gumi 39313, Republic of Korea; yusikchoi62@gmail.com
- Department of Geography and Environmental Studies, Texas State University, San Marcos, TX 78666, USA
- \* Correspondence: ag22@txstate.edu

**Abstract:** In this article we explore the text of the over 16,000 historical markers erected in the state since 1936, using GIS and corpus linguistics to determine the *where*, *how*, *what*, and *when* of *how* Texas memorializes its racial and ethnic groups. Unsurprisingly, our results indicate that the story of Texas is implicitly a narrative of white people. More interestingly, the term "African (Americans)" begins to be commemorated especially after the 1990s, but only in stories of community, religion, school, and children, as Texas historical markers do not to dwell on narratives of slavery, the civil rights movement, and lynchings. "Indians" and "Mexicans" in the 1930s and 1960s exemplify the most egregious case of derogatory semantics we found in the markers. As concerns racial and ethnic groups, in general they tend to be memorialized where they were historically present, whether or not such groups are still there. The analysis also reveals the increasing concentration of the markers in urban areas.

Keywords: commemoration; corpus linguistics; historical markers; GIS; Texas

## 1. Introduction

Commemoration practices in the United States are often geared towards the establishment and reinforcement of identities, especially when it comes to race and ethnicity. The various groups that constitute American society have largely assimilated into a multicultural and multiethnic population, but they have also often engaged in brutal conflicts with each other, including the Native American genocide, slavery, and the civil rights struggle, to name a few [1-4]. The shared memory of these conflicts has often helped the victims of violence unite and confront past and present injustices perpetrated by the dominant groups, with a reverberation in commemoration practices [5–7], as demonstrated by the removal, relocation, or renaming as of February 2021 of more than 160 Confederate statues in the aftermath of the murder of George Floyd [8]. Geographers have tracked and interpreted the contested memories of the races and ethnicities of the United States through the lens of political and economic perspectives that reveal social injustice and that view the landscape as a text written and read by social agents [4,9]. In doing so, the "new" cultural geographers who emerged in the 1980s contend that the common sense shared in a society is also artificially constructed by social agreements [10–12]. The text and language metaphors are central to this theoretical framework that sees landscape as "communicative devices that encode and transmit information", like written and spoken words [13] (p. 4). This is the literary concept of intertextuality, the idea that all texts constantly write and rewrite each other. When defining a text as an object of interpretation, reading situates the text in a context, defined as an ideological structure that social members believe to be true [14]. However, the endless revision of meaning relegates the context to an arbitrary and ephemeral status, one in which what is believed to be true today can be refuted and rejected tomorrow. This upheaval of the accepted common sense is especially evident during political revolutions, in which a new ideology and a new common sense replace the old [15,16]. Still, this process does not always work as planned. To counteract the desire of



Citation: Choi, Y.; Giordano, A. The Texas Historical Markers Program: Racial and Ethnic Narratives. Geographies 2023, 3, 779–800. https://doi.org/10.3390/geographies3040042

Academic Editor: Luca Salvati

Received: 14 September 2023 Revised: 6 November 2023 Accepted: 1 December 2023 Published: 5 December 2023



Copyright: © 2023 by the authors. Licensee MDPI, Basel, Switzerland. This article is an open access article distributed under the terms and conditions of the Creative Commons Attribution (CC BY) license (https://creativecommons.org/licenses/by/4.0/).

the dominant social groups to establish an everlasting narrative, counternarratives such as the George Floyd protests may emerge.

Inheriting the metaphors of text, context, and intertextuality, geographers who study commemoration in critical perspective developed a concept of "textual politics", where language and narrative in the commemorative inscriptions forge one-sided interpretation of history [17–19]. The power of text can stand up for social minorities when they accurately record their historical plight as a means of protest, but it is more often prominent as those in power decide what to include in or exclude from commemoration to promote an "official" narrative. In the United States, race and ethnicity are crucial to understanding textual politics because, as Bright et al. [20] suggest, Anglo whites and males wield their privilege to author inscriptions etched on memorials, silencing African Americans, Native Americans, women, and other minorities. Hanna and Hodder [21] demonstrate how geographers can study textual politics not only by counting the number of historical markers by topic but also by examining the inscription's accessibility and legibility on the landscape.

In studying the narratives of commemoration, geographers have borrowed theories and methods from linguistics [22,23], including corpus linguistics (CL), a technique which uses digital methods to analyze and interpret "big data" of text [24–26]. Narratology, the art of temporally sequencing events, has also had a crucial impact on commemorative storytelling and its geographic implication. Thus, memorial facilities appropriate historical spaces as a narrative medium at various scales of analysis [27]. Narratologists employ a poststructuralist conceptualization of text, one in which narratives are constructed by social agreements and understood differently depending on context. Since writing and rewriting allow multiple interpretations of a certain narrative, geographers' role is to anchor those readings in space, for example, by explaining regional uniqueness or by mapping a character's travel route. This anchoring process creates spatial patterns that work as narrative sequences and that help readers make sense of the complicated interactions that occur in a text [28–30].

Commemorative studies often adopt mixed methods analytical frameworks in order to take advantage of quantitative and qualitative tools and techniques and overcome the limitations of both [31]. By doing so, researchers are able to question both where the memory is located and *how* it is narrated. As concerns the *where*, in part as a result of the "spatial turn" in the digital humanities [30,32,33], GIS is increasingly being used in collaborative studies on public memory [20,21,34]. This interdisciplinary trend stems from humanities scholars' attempt to combine historical GIS, narratology, and textual analysis [35]. As for the how, some geographers have tackled this question by conducting content analysis and discourse analysis. In the former, the researcher counts and analyzes the number of commemorative inscriptions, with emphasis on text and narrative topics; in the latter, the emphasis is on interpreting the author's intent and context in which the text was created, including power dynamics and issues of social justice [18,19,36]. In this article, we study the how predominantly from a content analysis perspective. Geographers are especially interested in the underrepresentation and/or stigmatization of racial and ethnic minorities, under the assumption that uncomfortable realities are revealed only after debunking the ostensible innocence of everyday language. A characteristic of these studies is that they follow a deductive approach in which the researcher decides which terms are selected for analysis before reading the text [18,20,37]. For example, Hanna and Hodder [21] group monument inscriptions by the predetermined categories "Native American", "Segregation or civil rights", and "Slavery or emancipation".

In our study we employ instead an inductive approach using CL, a technique that has been used by geographers [24–26], although not to study commemoration. CL computes and indexes large bodies of digitized text (a corpus) in search of grammatical, thoughts, and sentiments patterns—this distant reading of text mirrors what GIS does in its search for spatial patterns in geographic data [38]. For example, word frequency counts provide a window into which themes are commemorated. In our study, "African American" emerged as a key element of commemoration because it is one of the most frequent terms mentioned

in the corpus we examined. In doing so, CL shifts the focus of the analysis from the researcher to the commemorative inscription itself [39]—in other words, CL is especially suited to content analysis. Another characteristic of CL is that it can perform semantic analysis—this process is called tagging in corpus linguistics—and therefore may reveal broader patterns beyond the lexical meaning of individual terms; by doing so, words and phrases are placed in context to disambiguate their grammatical usage and implication, more fully satisfying the how question posed by discourse analysis [40,41]. Combined with word frequencies, semantical analysis can reveal general or specific trends in corpora of millions of words [42]. The result is that both the exceptional and the unexceptional emerge, as it should be, considering that the exceptional can open a window into what is not immediately visible. CL is especially useful when it comes to comprehensive reading of thousands of historical markers as opposed to the previous methods, which examine textual politics and conduct discourse analysis by selecting only a few sample inscriptions [17,19]. In this article, we look at the Texas Official Historical Markers program through a combination of CL, narratology, and GIS to determine the where, how, and when of Texas racial and ethnic narratives.

## 2. Materials and Methods

A historical marker is a small, durable object etched with inscriptions commemorating historical sites, individuals, societies, events, and other significant topics. These inscriptions tend to be articulated narratives difficult to analyze at scale, as is the case in Texas, where, as of June 2022, there were more than sixteen thousand markers, for a total of over two million words. Texas' is by far the largest historical marker program in the United States (Virginia's, the second largest program, includes slightly below 2600 markers) [43]. The Texas official commemoration program has been reviewed in some detail elsewhere, but never studied in its entirety as we do here [44–46].

The history of Texas is characterized by a myriad of conflicts and reconciliations among different groups (e.g., Native Americans, European Americans, Hispanics, African Americans, and Asian Americans) and by the central role played by its victorious war of independence from Mexico in 1836 (later to be known as the Texas Revolution). Many authors have highlighted Texas' uniqueness [47–49], but no researchers have used its vast commemorative program to answer the question of how the state tells its history. In this article, we look at *how* Texas markers record the history of the state's various racial and ethnic groups, in which narrative context (positive, negative, or neutral), and *where* and *when* these stories are told.

The Texas Historical Commission (THC) has administered the Texas Official Historical Marker program since 1962. The first historical markers, erected for the centennial anniversary of the Texas Revolution in 1936, were typically made of granite and came in different shapes, colors, sizes, and engraving styles; the text engraved was shorter than in today's aluminum plates [50]. While members of the public can propose that a marker be erected, it is the THC that has the final say on the creation of a marker: as the guidelines clearly state, "the wording of the state marker inscriptions is the sole responsibility of the THC" [51]. Typically, the first draft of a potential new marker's inscription is proposed by a county's historical commission, to be sent to the THC for final approval at the state level. After the manufacturing and dedication of a new marker, the THC updates its markers dataset every first day of the month on its official website [https://atlas.thc.texas.gov/ (accessed on 1 June 2022)] and allows the free download of the dataset's latest version. Monthly updates include the addition of newly built markers, the correction of errors, and the filling up of missing information. Users can view the markers, as well as other state landmarks and the location of the state's historic cemeteries, on the THC's interactive map.

The marker dataset is provided in .csv and .shp formats to allow users to open, view, and modify the data in a GIS environment. The THC dataset we used is updated to 1 June 2022. Once downloaded, the data were preprocessed, which involved filling up missing information (year of erection, latitude/longitude, and inscription), correcting diacritic

marks, and counting the number of racial/ethnic words per marker. The following user-provided online databases helped supplement the missing element of the official dataset:

- 1. Hmdb.org [(https://www.hmdb.org/ (accessed on 25 May 2023)]/): Markers' text, erected year, latitude/longitude, and timestamped photographs as uploaded by internet users;
- 2. Waymarking.com [https://www.waymarking.com/default.aspx (accessed on 25 May 2023)]: Markers' text, erected year, latitude/longitude, and timestamped photographs as uploaded by internet users;
- 3. Weebly.com [https://texashistoricalmarkers.weebly.com/ (accessed on 25 May 2023)]: Markers' text, erected year, and latitude/longitude. There are also photographs, but with no timestamp;
- Wikipedia.org [https://en.wikipedia.org/wiki/List\_of\_Recorded\_Texas\_Historic\_ Landmarks\_(Anderson-Callahan) (accessed on 25 May 2023)]: List of the Registered Texas Historic Landmarks (RTHL). Latitude and longitude are assigned to nearly all records, but not all photographs are timestamped;
- 5. Findagrave.com [https://www.findagrave.com/cemetery (accessed on 25 May 2023)]: Cemeteries or gravestones with historical markers. Cemetery's latitude/longitude and timestamped photographs are uploaded by internet users.

Our study covers the period from 1885, when the first marker was erected, to 2019. We excluded markers erected after 31 December 2019, to facilitate our analysis, which is organized by decades. Another reason for excluding the years 2020–2022 is that inscriptions on many markers erected during that period were missing from the THC dataset, replaced by the note "marker pending". The final dataset contained 2,141,918 words inscribed in 16,235 markers.

We performed corpus linguistics analysis on the Texas historical markers dataset using Wmatrix [41]. The software performs three main functions. First, it generates two frequency lists. One tabulates all the words, while the other classifies words by part of speech (POS) based on the Constituent Likelihood Automatic Word tagging System (CLAWS4) [40]. The word and POS frequency lists highlight the most prominent lexical and grammatical features of the text analyzed. Second, Wmatrix analyzes collocation—the occurrence of two or more words within a short distance of each other [41] (p. 16)—and identifies statistically significant word combinations within a span of two or more words. There is no agreement on the best size of a word span, but for texts in English corpus linguists usually employ a span of four words to the left and right of the word analyzed [52,53]. Collocation is often used to infer the narrator's underlying intention, ideology, or assumption when they use a word [24]. Third, Wmatrix highlights semantic collocates to identify each word's role and usage within a sentence. For instance, users can organize the terms "happy", "sad", and "angry" into a single category of "emotion" to examine the sentimental discourse running through a corpus. To do so Wmatrix uses an automatic tagging system called the UCREL Semantic Analysis System (USAS), developed by the University Centre for Computer Corpus Research on Language (UCREL) at the University of Lancaster in the United Kingdom. The system uses a customized version of the Longman Lexicon of Contemporary English in which words are subdivided into twenty-one semantic categories identified by alphabet letters, which are then further subdivided into 232 subsets. For instance, Tag S relates to terms relative to social actions, states, and processes; S2 refers to people in general, and S2.1 to human females. Comparing word and semantic collocates is a fundamental step in discourse analysis because the former examines words within the text while the latter allows the researcher to start inferring the intentions and ideology of the narrator—the THC in this case.

Although Wmatrix can help answer questions of *what* and *how*, inquiries about the *where* and *when* also matter. The issue of *when* is worth examining because commemoration trends tend to vary over space and time. To look for spatiotemporal patterns in the text of historical markers, we used SaTScan to answer the question of *where* and *when* a certain word was most used. (For geographers' use of SaTScan, see [24,54,55].) We selected the

Poisson model option to measure the probability of word occurrences in space and time; Monte Carlo replication in SaTScan enhanced the robustness of results by comparing 1000 independent trials—the original data plus 999 randomized permutations—to increase the *p*-value to 0.001 [56]. The Poisson model of space—time clusters requires three input files: geographic coordinates, case, and population. The Texas dataset assigns a pair of latitude and longitude coordinates to each marker, which is therefore recorded as a point, and SaTScan determines the odds of a marker mentioning a certain word by chance, starting with a null hypothesis that all words in the text of marker are randomly chosen. A cluster is found once this hypothesis is rejected, indicating that spatial and temporal patterns in the usage of words are present and are statistically significant.

Output clusters are displayed as circles on the ground and are mappable in GIS. The circle becomes a spatiotemporal cylinder on the y-axis. The smallest possible cluster with time contains only one marker and has a radius of zero; the cluster can be so large to include 50% of all words in the dataset. There is no consensus on proper cluster size. As Kulldorff [57] did, in this study we set a cluster's maximum size at the 50% level.

## 3. Results

## 3.1. Quantitative Summaries

Table 1 shows the twenty words most frequently mentioned in Texas markers, subdivided by categories. The first column lists the most frequent terms and the next four list the most frequent adjectives, common and proper nouns, and verbs. Most words are typically found in any English language corpus ("a", "the", "in", "of", and the like) but others are more specific ("Texas", "church", and "cemetery"). Wmatrix detected word pairs like "United\_States" and counted them as a single term, and did the same for "american", which includes "American", "AMERICAN", and "american". Wmatrix disambiguated each word's POS depending on its context and linguistic patterns, which allow differentiating adjectives from nouns for the word "native". "American", "mexican", "african", "indian", and "german" were also recorded both as nouns and adjectives, although they do not appear in the table as they are not in the list of top twenty terms by category. The automatic disambiguation process usually requires manual corrections, including in this study [42,58]. For example, Wmatrix initially categorized as adjectives the word "civil\_war" (mentioned 2216 times), "baptist" (1507), and "methodist\_church" (1399), so we had to manually reclassify them as nouns. In the proper noun column, we also merged "U.S". (889) with "U.\_S". (537) and changed the ranking of the term accordingly. "Texas\_1936" (799) and "Texas\_Sesquicentennial" (436) were removed from the list of the top twenty proper nouns because they appear at the end of many inscriptions to mark the occasion for the erection of the marker, as in "Erected by the state of Texas 1936" and "Texas Sesquicentennial 1836–1986" [50].

**Table 1.** Word and POS frequency lists.

D 1	Ove	erall	Adjec	tives	Common	Nouns	Proper No	uns	Ver	bs
Rank	Word	Freq.	Word	Freq.	Word	Freq.	Word	Freq.	Word	Freq.
1	the	145,639	historic	5188	church	10,899	Texas	16,859	was	32,616
2	in	73 <i>,</i> 975	new	4413	cemetery	10,713	civil_war	2216	were	8447
3	of	72,508	early	3471	community	7194	U.S.	1426	is	8215
4	and	71,766	local	2769	area	6508	Houston	1184	became	4046
5	a	46,847	other	1955	site	6454	San_Antonio	1031	had	3789
6	to	35,018	original	1742	school	6252	Mexico	893	recorded	3372
7	was	32,616	old	1741	building	6195	Austin	869	has	3170
8	for	19,740	native	1644	land	5720	Galveston	739	began	2918
9	by	17,806	american	1453	state	5453	United_States	728	served	2883
10	Texas	16,915	small	1126	family	5154	Dallas	688	are	2689
11	as	16,146	mexican	1100	property	4741	Tennessee	573	built	2681

Table 1. Cont.

D 1	Over	all	Adjectives		Common N	<b>Jouns</b>	Proper No	uns	Verb	s
Rank	Word	Freq.	Word	Freq.	Word	Freq.	Word	Freq.	Word	Freq.
12	this	13,444	african	1082	county	4188	John	560	known	2509
13	's	12,151	nearby	1071	town	3915	Fort_Worth	511	built	2504
14	on	12,100	prominent	1014	house	3675	Santa_Fe	408	died	2353
15	church	10,905	oldest	990	landmark	3585	Alabama	402	buried	2261
16	cemetery	10,717	large	986	years	3524	Rio_Grande	399	named	2158
17	first	10,615	indian	978	congregation	3505	William	394	erected	1969
18	with	10,498	present	972	members	3475	Pacific	354	served	1960
19	his	10,124	military	962	home	3109	Corpus_Christi	353	been	1935
20	from	9933	german	898	marker	2849	Missouri	348	established	1927

Overall, the POS table supports the idea that Texas' uniqueness derives from its geography as a multicultural borderland [47–49]. Given the marker's nature as a historical text, it is not surprising that most adjectives relate to time ("historic", "new", "early", and "old"). The distinctive characteristic of the Texas narrative is more forcefully witnessed by race and ethnicity ("mexican", "african", "indian", and "german"), with other adjectives primarily referring to historical or geographical significance ("original", "nearby", "prominent", "oldest", and "present"). Counter to the stereotype that "everything is bigger in Texas", "small" is found more often than "large", possibly to remark on the state's progress from a humble start to the current prosperity. Examples include a church which started as a "small building" ("Harmony Baptist Church" marker), a "small community" of ethnic settlers ("Gruenau Turn and Schuetzen Verein"), and a "small group" of people gathering in association ("The Woman's Study Club of Holland"). Such examples of historical contrast are a popular literary technique used to add dramatic flavors to the storytelling. Geographic themes dominate the common nouns list, with a majority related to types of buildings ("church", "cemetery", "school", "building", "house", and "home") and others more general ("community", "area", "site", "land", and "property"). As expected in a state program, there are references to jurisdictions ("state", "county"). This wide array of geographic reference is due to the marker's versatile spatiality: markers can tell stories that have occurred not only at one location but also along a route or in a region [27]. The geographic specificity of Texas stands out more conspicuously in the proper nouns list. "Texas" is of course the most frequently used term but note that "Mexico" is more frequent than "United\_States", due to Mexico being closely intertwined with the history and geography of the state, especially in the 1800s. The term "civil\_war" is also prominent, due to the erection of hundreds of markers on the centennial anniversary (1965) of the end of the Civil War.

The preponderance of the past tense form of verbs attests to the historical and commemorative nature of the dataset. The terms "built" and "served" are recorded twice as a past tense and as a past participle. Following the three forms of the verb "be" at the top of the list, "became" registers both the passage of time and the change of landscape. "Recorded" is mainly used as a signature, as in "Recorded Texas Historical Landmark". "Served", "died", "buried", and "erected" are characteristic of the 1936 markers celebrating the heroes of the Texas Revolution, which include military rank and affiliation, battles fought, and when they died. In 1936, markers were also erected along highways to introduce travelers to local history, typically with information about when a county was established and where its name came from.

In addition to their commemorative nature of places and events, the markers also tell the unique history of the peoples of Texas (Table 2). The five most frequent racial/ethnic words are "indian" (2055 times), "mexican" (1281), "german" (1256), "african" (1213), and "spanish" (884). Note that the totals vary from the table because we excluded markers erected in the 1940s and 1950s, a period during which only twenty new markers were installed. None of the racial/ethnic words in Table 2 were mentioned more than five times

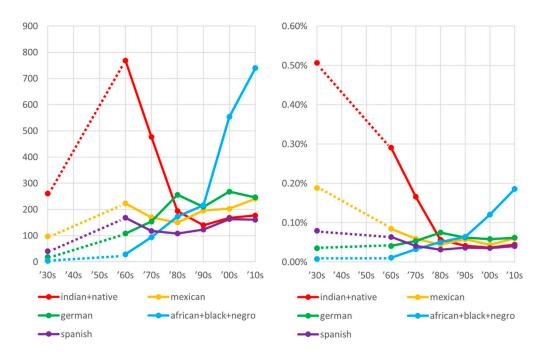
between 1940 and 1959. Included in the word counts are all forms of a term: singular and plural, upper and lower cases. Depending on context, these terms may refer to people, languages, or architectural styles. To explore the racial and ethnic theme, Table 2 includes terms that do not appear in the top twenty list but are variations of the five terms listed above, including "native", "black", and "negro" to testify to historical changes in American linguistic practice [59–61]. The words' polysemy demanded a close reading to remove usages of no interest to this study, such as when "black" refers to a color or to a last name. Manual checking dramatically reduced the count of "native" from 1776 to 135, and of "black" from 1208 to 478 ("negro" had no use other than racial).

Decade	Indian	Native	Mexican	German	African	Black	Negro	Spanish	Total Word
1930s	260	1	97	18	0	2	2	41	51,525
1960s	760	8	223	107	2	1	26	168	263,616
1970s	476	1	170	154	5	64	25	118	287,440
1980s	193	1	150	256	22	146	5	108	342,061
1990s	120	20	196	207	175	30	11	123	337,259
2000s	123	45	203	268	439	94	21	163	459,534
2010s	118	59	241	246	570	141	29	161	398,020
Total	2050	135	1280	1256	1213	478	119	882	2.139.455

**Table 2.** Word frequency list by decade.

Table 2 clearly illustrates that the official Texas historical markers program memorializes some groups more than others and that this changes over time. The word "indian" is the most frequent (2055) overall and also the most frequent until the 1970s. "African" remains rare until the 1990s, when the terms started to be used together with "American" to replace "black" or "negro". The term "negro" came under scrutiny by activists—who favored "black"—in the 1960s [59], but the Texas markers program kept using it until the 2010s, although only in conjunction with the names of social organizations or buildings. The use of "black" almost disappeared in the 1990s but gradually regained popularity in the next three decades. "African" suddenly appears after Reverend Jesse Jackson proposed the term "African American" in 1988. The most prominent feature of "african" is its increasing frequency of use, which stands in contrast with other racial and ethnic terms, whose popularity tend to come and go. Overall, the 1990s are a turning point for cultural diversity as the new entries "native" and "african" became more and more used.

The word counts in Tables 1 and 2 are absolute and therefore must be taken with caution when comparing across decades, as there is a risk of over or underrepresentation. Relative frequencies (Figure 1)—obtained by dividing absolute frequencies by total word count—are more appropriate indications of relevance. Note how the absolute frequency value (left) for the combination "indian+native" peaked in the 1960s, but its relative frequency—and therefore its prominent role as a topic for commemoration—was actually much higher in the 1930s. In the case of "african+black+negro", the relative frequencies confirm a steep increase in the 1990s and in the two decades that followed, but such an increase is not as strong as Table 2 would suggest. All other groups remained below the 0.1% value, except for "mexican" in the 1930s, a result of the 1936 commemoration of Texas independence (98% of the 1930s markers, or 1078 out of 1095, were erected in 1936). The term "spanish", in reference to the rulers of Texas before Mexico, mirrors the pattern of Mexico in most decades, in spite of Spain's defeat in 1821. Poyo and Hinojosa [62] (p. 395) note that early Texas historians downplayed the Spanish colonial system as "pervasively backward, irrational, inferior" and emphasized the enlightening role of Anglo Americans against "ignorance and despotism". Overall, the analysis of relative frequencies flattens temporal differences. With the exception of "indian+native" until the 1980s, "mexican" in 1936, and "african+black+negro" starting in the 1990s, Texas is quite consistent when it comes to which groups are commemorated.

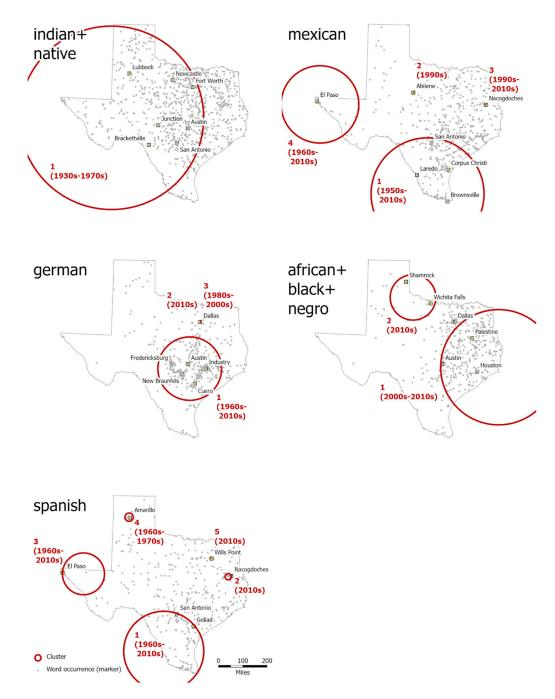


**Figure 1.** Word frequency by decade. The charts show the absolute (**left**) and relative (**right**) frequencies. The 1930s and 1960s are connected by dashed lines to indicate the hiatus during the 1940s and 1950s.

Digging deeper, SaTScan reveals local differences that are not evident at the scale of the state (Figure 2), while also confirming that sites of commemoration tend to concentrate around the largest cities for public attention and support [5]. This also tends to occur in commemoration practices outside of Texas, influenced by cultural traditions and the heritage of specific places [20,63,64]. Figure 2 summarizes the results of SaTScan analysis, and Table 3 includes information on the statistically significant clusters identified in Figure 2. Note that each cluster's statistical significance is defined by the p-value and the log likelihood ratio (LLR): high LLR values indicate a low probability that a cluster may occur by chance. As concerns the p-values, a cluster is generally statistically significant when its p-value is less than 0.1 (confidence level of 90%) or less than 0.01 (99%). Thus, the fifteen clusters in Figure 2 are all statistically significant.

**Table 3.** Space time clusters (p value  $\leq 0.001$ ).

Word	Cluster Rank	Radius (km)	Start Year	End Year	Number of Word Markers	Number of Total Markers	LLR	p Value
indian+native	1	609.925	1930	1979	725	8291	755.584	0.000
	1	372.773	1950	2019	298	2126	245.556	0.000
	2	0.000	1990	1999	1	1	34.227	0.000
mexican	3	0.050	1970	2019	4	7	32.678	0.000
	4	257.338	1960	2019	35	199	24.899	0.000
	1	210.945	1960	2019	605	5574	542.592	0.000
german	2	0.000	2010	2019	1	1	23.176	0.000
	3	0.889	1980	2009	2	2	19.971	0.000
african+	1	383.557	2000	2019	362	7745	394.437	0.000
black+negro	2	150.886	2010	2019	14	407	36.544	0.000
	1	264.701	1960	2019	194	1523	157.313	0.000
	2	20.897	2010	2019	12	61	97.998	0.000
spanish	3	139.226	1960	2019	22	135	29.830	0.000
-	4	27.546	1960	1979	12	77	21.670	0.000
	5	0.000	2010	2019	1	1	18.240	0.001



**Figure 2.** Space–time clusters (p value  $\leq 0.001$ ).

The cluster for the combined terms "indian+native" is by far the largest in size and also the earliest in time (1930s–1970s). It is centered in the western part of the state, historically a frontier land into which Anglo settlers moved and where they encountered Native American tribes [47,49,65]. Note that "indian+native" markers are also numerous in Fort Worth, Austin, and San Antonio, cities that have played a prominent role in the history of the "Old West". The large size of the western cluster tells us that the pair "indian" and "native" is dispersed enough that smallest, more localized clusters, do not emerge. As for the topics of the markers, they memorialize violent events for the most part, including whites fighting Native Americans at Forts Belknap and Clark (in Newcastle and Brackettville), a ranch established after the removal of nomadic buffalo hunters in northwest Texas (Lubbock), the victims of multiple Indian attacks (Junction), or a compassionate Indian agent murdered by a white man (Newcastle). Others memorialize the collaboration between Indians and the

U.S. army, as is the case with Seminole scouts (Brackettville) and with Tonkawas serving the Confederacy (Newcastle).

The word "mexican" forms two clusters, one in South Texas that extends as far north as San Antonio and is the result of the settlement and migration of Hispanics to the area [48], and the other centered in El Paso in the western part of the state. While El Paso's cluster is large, small clusters, temporally and geographically concentrated, are found around Nacogdoches and Abilene in different parts of Texas. In Nacogdoches, four markers surrounding the city hall refer to "mexican" fifteen times in total (1979, 2008, 2009, and 2019). In the case of Abilene, there is only a single marker, "Mexican-American/Americanization School", but in it "mexican" is used ten times (1997). This is not the case for the El Paso cluster: in only three markers the term occurs more than twice, with a maximum of five in the "Trinidad Concha" marker.

For those who know the history of the state, the size and location of the "german" cluster in central Texas is no surprise (the LLR value is second only to "native+indian", indicating high statistical significance). German migrants predominantly settled in Fredericksburg, New Braunfels, and Industry in the central part of the state, but two small clusters are found near each other (4.7 miles) in Dallas. The term "german" in the two Dallas clusters is used eight times in the marker "Sons of Hermann in Dallas" (2011) and eight times in two separate markers—four times each in "St. Paul's Evangelical and Reformed Church" in 1989 and "Zion Lutheran Church" in 2006.

As concerns "african+black+negro", two clusters are statistically significant, the first and largest is in east Texas for the decades 2000s and 2010s, the second includes Shamrock and Wichita Falls in the 2010s. The two cities share similar commemorative narratives centered around African American churches and schools. Additionally, a marker in Shamrock tells the story of African American soldiers helping move Native Americans to reservations ("Buffalo Soldiers at Fort Elliott", 2012) and one in Wichita Falls commemorates the influx of Black immigrants attracted by the oil boom of 1918 ("Dr. Annie Davis Roark", 2016).

Finally, the spatiotemporal clusters for "spanish" are not very well defined: most are small and far from each other, and the highest LLR score here is the lowest recorded (Table 3). The two clusters with relatively high LLR score include three cities which came to prominence during the Spanish colonial era from 1690 to 1821: San Antonio, Goliad, and Nacogdoches. The third around El Paso is spatially and especially temporally similar to the cluster for "mexican". In Amarillo, identical markers were placed around the city in 1965 to explain that the name of the city comes from *Arroyo Amarillo*, the Spanish name given to a nearby creek. The cluster, however, is short lived and in fact the term was not used in any other city marker from 1974 to 2011 ("American Legion Hanson Post No. 54"). The fifth cluster is very small and only contains one marker in Wills Point: in it, the term "spanish" recurs six times ("Philip Nolan Expeditions into Spanish Texas", 2014).

To conclude this part of the analysis, we compared the location of markers with population distribution at the county level, like others have done [20,64]. To do so, we mapped 2020 census population data and superimposed the clusters just described for comparison; for population of German ancestry, we used the ethnic table from the American Community Survey in 2015 [66]. The population was normalized by county total as in Figure 1 to allow for meaningful comparison. We also adopted the collective category "Hispanic" from the census to overlay the word clusters of "mexican" and "spanish", distributed in the similar regions. Moreover, the American Community Survey has a countylevel table for Mexican-descent but not for Spanish-descent. Overall, the distribution of the Hispanic, German, and Black population tends to match markers clusters (Figure 3). In the case of Hispanics, they are and have always been especially numerous in South Texas and along the border, seeking cultural homogeneity and physical proximity to Mexico. Early German colonizers settled in the central part of the state, and they are still there. Blacks were typically taken to Texas against their will from the eastern U.S. cities and ports by slave traders and owners. After emancipation, freed Blacks remained in the eastern part of the state, often moving to its cities for job opportunities and a chance at creating

strong communities, but the oil boom attracted African Americans to the northwest part of the state as well [67]. Also notable is the lack of overlap, except in a few areas, between Hispanics and Blacks, with the two groups historically divided along a line that runs from Texarkana to San Antonio, a pattern that continues today [48].

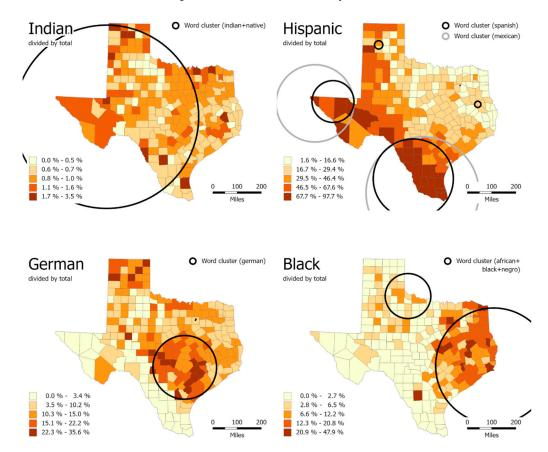


Figure 3. Percent of population by county. Source: United States Decennial Census 2020.

Finally, the clusters for "indian" are the only ones that do not overlap with current population distribution, the tragic result of the expulsion of Native Americans from much of the state and the scattering of those who stayed across Texas, including in some large cities. It is striking that while other ethnic groups have remained in the same places where they were originally—a history of survival—for Indians the markers tell a story of defeat. This is the dark side of the myth of the frontier that has captured so much of the state's imagination.

## 3.2. Qualitative Semantics

In this section we address the *how* and *why* of commemoration in Texas by looking at collocation. Collocated pairs of words can follow each other (e.g., "African American") or be separated by one or more words ("band" of "Indians", "Mexican" general Santa "Anna"). Wmatrix generates collocation lists by single words or by semantic tags. The collocate lower-case and upper-case initials are listed separately ("School" and "school" as collocates of "African") as are plural and singular forms of a noun ("German immigrant" vs. "German immigrants"). Close reading after processing in Wmatrix is a necessary step to remove nonrelevant collocations ("native stone"). Wmatrix sorts results by the log likelihood (LL) value, which measures the probability of a meaningful association. A collocation with high LL means that words pairing in the text is intentional rather than occurring by chance. All collocates in Table 4 are statistically significant: LL values above 15.13 are equivalent to a *p*-value of less than 0.0001.

Table 4. a. Word collocate list. b. Word collocate list. c. Word collocate list.

		a. V	Nord collocate	list.		
		Total		I	ndian+Native	
Rank	Collocate (Left)	Collocate (Right)	LL	Collocate (Left)	Collocate (Right)	LL
1	Recorded	Landmark	43,085.87	Indian	raids	1012.54
2	Historic	Landmark	40,395.72	Indian	Territory	985.31
3	Recorded	Historic	37,929.49	Native	Americans	884.13
4	Marker	Property	31,010.42	against	Indians	779.85
5	Marker	State	30,495.11	Indian	fighter	546.35
6	Texas	Landmark	27,332.60	hostile	Indians	504.36
7	State	Texas	26,848.73	Indian	attacks	489.53
8	Civil	War	25,712.21	Comanche	Indians	463.23
9	Recorded	Texas	24,760.51	Indian	tribes	437.04
10	property	State	24,519.56	killed	Indians	411.58
11	Baptist	Church	22,644.50	Native	American	362.67
12	Texas	Historic	22,440.06	Indian	raid	295.43
13	property	Texas	15,436.37	Karankawa	Indians	295.26
14	Methodist	Church	15,292.75	protection	Indians	286.03
15	World	War	14,995.94	Native	tribes	193.43
16	San	Antonio	14,161.29	Indian	agent	182.59
17	post	Office	14,135.31	against	Indian	181.54
18	burial	Ground	13,590.25	Kiowa	Indians	178.57
19	World	II	13,103.92	Indian	Creek	176.06
20	First	Church	11,319.48	Caddo	Indians	172.91
21	Erected	State	10,781.90	savage	Indians	172.48
22	United	States	10,741.01	band	Indians	164.61
23	War	II	10,217.38	Indian	territory	157.91
24	African	American	8834.95	Indian	Wars	153.44
25	county	Seat	8401.19	Indian	trail	152.83
26	Fort	Worth	7861.01	Indian	attack	152.08
27	San	Jacinto	7648.82	attacked	Indians	142.84
28	Rio	Grande	7540.63	Christianize	Indians	130.48
29	Erected	Texas	7499.22	Indians	reservations	127.16
30	Corpus	Christi	7046.14	Apache	Indians	126.77

# b. Word collocate list.

Rank	Collocate (Left)	Mexican Collocate (Right)	LL	Collocate (Left)	German Collocate (Right)	LL
1	Mexican	War	1155.28	German	language	422.83
2	Mexican	Government	516.85	German	settlers	406.48
3	Mexican	American	453.78	conducted	German	280.48
4	Mexican	Grant	373.98	German	Lutheran	268.22
5	Mexican	Revolution	296.46	German	Emigration	244.29
6	Mexican	Army	280.13	German	heritage	231.54
7	Mexican	Troops	228.06	German	prisoners	193.09
8	Mexican	Army	222.25	German	families	183.32
9	Mexican	Land	173.72	German	descent	177.42
10	Mexican	Descent	164.41	German	English	174.07
11	Mexican	Americans	164.31	services	German	172.91
12	Mexican	Border	154.36	German	native	165.15
13	advancing	Mexican	145.84	German	settled	163.24
14	against	Mexican	119.47	German	area	152.36
15	Mexican	Anna	116.15	Lutheran	German	149.12
16	Mexican	War	115.64	German	Evangelical	147.53
17	Mexican	Santa	109.94	German	Czech	130.08
18	received	Mexican	108.94	German	inscriptions	110.58
19	Mexican	Rule	105.01	Church	German	107.49
20	veteran	Mexican	103.95	German	settlement	97.86

Table 4. Cont.

b. Word collocate list.									
Rank	Collocate (Left)	Mexican Collocate (Right)	LL	Collocate (Left)	German Collocate (Right)	LL			
21	Mexican	Forces	97.74	Czech	German	93.91			
22	Mexican	General	89.05	predominant	ly German	93.76			
23	Mexican	Coahuila	85.25	German	Church	91.40			
24	Mexican	<b>Immigrants</b>	81.99	German	until	89.36			
25	Mexican	Railway	70.33	Many	German	87.13			
26	Mexican	Traders	68.82	German	immigration	86.73			
27	Mexican	Railroad	66.29	House	German	84.31			
28	escape	Mexican	64.58	German	Catholic	83.99			
29	Fought	Mexican	64.06	tombstones	German	83.80			
30	Mexican	Invasion	62.17	reminder	German	80.04			

## c. Word collocate list.

	Af	rican+Black+Neg	ro		Spanish	
Rank	Collocate (Left)	Collocate (Right)	LL	Collocate (Left)	Collocate (Right)	LL
1	African	American	8834.95	Spanish	explorers	569.97
2	African	Americans	2936.26	Spanish	Colonial	493.17
3	African	Students	664.64	Spanish	style	290.02
4	African	Community	528.50	Spanish	Revival	270.09
5	first	African	367.45	Spanish	rule	191.96
6	African	Episcopal	365.26	Spanish	colonial	182.85
7	black	community	260.80	Spanish	mission	181.66
8	school	African	258.02	Spanish	explorer	165.53
9	African	Methodist	229.83	Spanish	missions	159.70
10	School	African	184.68	Spanish	grant	155.41
11	first	black	159.66	Spanish	word	133.90
12	education	African	136.27	Old	Spanish	132.26
13	African	children	132.10	Spanish	Trail	122.61
14	African	schools	127.23	French	Spanish	120.75
15	black	students	122.93	Spanish	revival	106.79
16	African	Church	119.38	Spanish	de	102.00
17	black	children	114.46	Spanish	American	99.56
18	white	black	112.72	Spanish	authorities	99.31
19	Houston's	African	108.31	Spanish	expeditions	95.82
20	Enslaved	African	106.65	Spanish	territory	73.88
21	Oldest	African	105.50	Spanish	land	73.37
22	African	citizens	105.50	Spanish	missionaries	69.95
23	area's	African	103.69	Spanish	architecture	67.06
24	serve	African	99.36	Spanish	Texas	65.06
25	historically	African	98.73	Spanish	governor	60.40
26	African	school	96.49	Spanish	influences	59.40
27	AFRICAN	<b>AMERICANS</b>	93.99	Spanish	settlements	58.46
28	AFRICAN	AMERICAN	87.90	Spanish	names	57.25
29	African	residents	86.36	Spanish	government	55.03
30	Negro	Hospital	83.75	Spanish	soldiers	52.37

Table 4a–c allows us to inquire about how different groups are characterized in the historical markers. Overall, all five groups are associated with positive, negative, and/or neutral narratives. For "indian" (Table 4a), markers overwhelmingly describe violent encounters between white colonists and Native inhabitants, including "Indian raid", "Indian fighter", "hostile Indians", "Indian attacks", and "savage Indians". All other pairs in the table are the names of Indian tribes (e.g., "Comanche Indians"), with no judgment. The collocates of "mexican" (Table 4b) are a mix of military and cadastral terms—a result of Mexico's land grant policy and the conflicts that ensued with Anglo settlers. Later, mark-

ers memorialize the role Mexican "descents" played in Texas history, from civil rights to everyday culture, in a vigorous affirmation of identity. The themes of commemoration for "german" stand in strong contrast to those for "indian", and emphasize cultural origin through immigration, language, family, and heritage. The only negative term, "German prisoners", refer to soldiers interned in camps in Texas during the two world wars. For the most part, "African American(s)" are commemorated in markers related to education, community, and religion, with only one pairing—"enslaved African"—testifying to slavery (Table 4c). Finally, for "spanish" the collocates refer to early exploratory expeditions as well as architectural terms ("Colonial", "style", and "Revival") (Table 4c). "Spanish" is also paired with "mission(s)", a center of religious conversion and practice as well as the social, administrative, and economic keystone of colonial Spain. As already mentioned, it is worth noting that while both Spain and Mexico ruled what is today Texas, negative connotations are associated more often with Mexico than with Spain, in spite of the arguably bloodier and more genocidal conduct of the latter. Considering that the two anniversaries of the Texas Revolution—the centennial in 1936 and the sesquicentennial in 1986—account for 10% of the total number of markers (1609 out of 16,235), we can confidently claim that hostility towards Mexico and Mexicans is in considerable part a result of the outsized role the Texas Revolution has on the collective memory of Texans [68].

In the last part of the analysis, we revisit collocation, shifting from lexical to semantical analysis—from content to discourse analysis. Automatic tagging also often required manual correction, as in "Indian reservation", which Wmatrix misclassified as an expression of doubt, and thus tagged as A7- in Table 5. We kept this and similar mistakes in the table as they are statistically significant but ignored the negative connotation. The semantic tags in Table 5 confirm the findings from the collocate analysis at the lexical level. Both "indian" and "mexican" are marked by negative or at least violent narratives, most evident in the prominence of tags G3, E3-, and their subsets: see, for example, G3c (infantry, cavalry, garrison) as a subset of G3 (raid, war, army) with positive signs occurring only in the sense of "belonging to a group" (tag S5+). Several neutral tags are collocates of these two groups, as in "native" Z2/S2mf (american), "indian" I2.1/S2mf (agent), and "mexican" I1 (grant). W3/M4 registers a perceived deep relationship of Native Americans with the natural environment. Finally, some hydrographic features in Texas are still named after their native name (e.g., Caddo Lake, Bowles Creek, and Navasota River).

**Table 5.** Semantic collocate list.

Rank	Word	LL	Tag	Description of Tag	Collocate (Sample)
1	indian	757.28	G3	Warfare, defense, and the army; weapons	raid, war, army
2	indian	695.58	E3-/S2mf	Violent, angry/People	fighter
3	native	570.92	Z2/S2mf	Geographical names/People	americans
4	indian	447.15	E3-	Violent, angry	fight, attack
5	indian	445.66	M7	Places	territory, village
6	indian	234.64	A7-	Unlikely	reservation
7	indian	197.50	S5+	Belonging to a group	tribe
8	indian	122.28	I2.1/S2mf	Business: generally/People	agent
9	indian	121.21	W3/M4	Geographical terms/Sailing, swimming,	creek, spring, lake
				and the like	
10	indian	116.89	X7+/Q2.2	Wanted/Speech acts	campaign
1	mexican	1344.39	G3	Warfare, defense, and the army; weapons	war, army, troops
2	mexican	585.38	G3c	Warfare, defense, and the army; weapons	infantry, cavalry, garrison
3	mexican	335.36	G1.1c	Government	government
4	mexican	243.48	G1.2	Politics	revolution, republic
5	mexican	233.46	I1	Money generally	grant
6	mexican	211.90	G3/S5+	Warfare, defense, and the army/Belonging to a group	company, regiment, troop
7	mexican	137.15	Z2	a group Geographical names	american

Table 5. Cont.

Rank	Word	LL	Tag	Description of Tag	Collocate (Sample)
8	mexican	131.61	W3	Geographical terms	land
9	mexican	126.29	M1	Moving, coming, and going	advancing, arrived
10	mexican	115.70	M7/G1.1	Places/Government	border, municipality
1	german	2755.89	M1/M7/S2mf	Moving, coming, and going/Places/People	immigrant, emigrant
2	german	333.13	M7/S2mf	Places/People	settler
3	german	254.08	A9+/S1.1.1	Getting and possession/Social actions, states, and processes	heritage
4	german	242.81	T2+	Time: beginning	founded, formed, established
5	german	218.05	Q3	Language, speech, and grammar	language
6	german	215.98	S9/S2mf	Religion and the supernatural/People	lutheran, protestant, pastor
7	german	199.84	M7	Places	town, village
8	german	169.01	M1/I2.1c	Moving, coming, and going/Business: generally	emigration, company
9	german	156.13	M1/M7	Moving, coming, and going/Places	immigrant, emigrant
10	german	131.69	S4	Kin	married, families
1	african	3409.95	Z2	Geographical names	american
2	african	2136.47	Z2/S2mf	Geographical names/People	americans
3	african	637.54	P1/S2mf	Education in general/People	teacher, student, professor
4	african	503.42	S5+c	Belonging to a group	community
5	african	202.04	P1/H1c	Education in general/Architecture, houses, and buildings	school
6	african	197.22	S9/S2mf	Religion and the supernatural/People	lutheran, protestant, pastor
7	african	197.15	S9	Religion and the supernatural	episcopal, methodist
8	african	130.31	S2mf/T3-	People/Time: New and young	children
9	black	130.10	P1/S2mf	Education in general/People	teacher, student, professor
10	black	97.01	S2mf/T3-	People/Time: New and young	children
1	spanish	683.94	M7/S7.1	Places/Power, organizing	colonial
2	spanish	615.05	M1/S2mf	Moving, coming, and going/People	explorer
3	spanish	283.98	X7+	Wanted	mission
4	spanish	266.67	X5.2+	Interested, excited, energetic	revival
5	spanish	159.32	X4.2	Mental object: conceptual object	style
6	spanish	119.01	Z2	Geographical names	american
7	spanish	112.94	I1	Money generally	grant
8	spanish	95.82	M1	Moving, coming, and going	expedition
9	spanish	89.24	W3	Geographical terms	land
10	spanish	84.59	Q3	Language, speech, and grammar	word

M tags mark the relation between "german" and migration, and in this narrative Germans also strive to improve their socioeconomic status in the new continent (T2+). Tales of "german" heritage (A9+/S1.1.1), language (Q3), and people and religion (S9/S2mf) also occur. The term "African" gained popularity in the 1990s, primarily in association with "american" (Z2) and "americans" (Z2/S2mf). The term "black" has a strong association with education (P1/S2mf) and children (S2mf/T3-). "Spanish" collocates with tags M7/S7.1 (colonial), which refers to both a political system and an artistic style. Immigration (M1) and American (Z2) are also significantly paired with this term, but Texas history adds a more distinctive flavor, with expedition (M1) and explorers (M1/S2mf) added to the mix. "Spanish" is associated with language because many features of the natural (e.g., rivers) and built (churches) environment have Spanish names. Texas itself derives its name from the Spanish transcription of the Caddoan Indian term *Teychas*, meaning allies or friends [49].

Table 6 looks at the semantic tagging of the five racial/ethnic words by decade to examine how their characterization changed over time. For simplicity, the table only lists the most likely collocate per decade rather than listing the top ten as in Table 5. We also separated "native", "black", and "negro" from "indian" and "african" in order to trace when the transition in their use occurred. The most striking feature of this part of the

analysis is that the topics of commemoration change from narratives of war and violent colonization to narratives of peace, development, and community. Each racial/ethnic group presents a similar trajectory, with some differences. For example, while "indian" has come to be associated with neutral collocates that refer to areas of settlement, movement, and villages (M7), the term "mexican" maintained for a long time its linguistic association with war, and even its association with politics (G1.2) is mainly due to its collocation with the Texas "revolution". "German" also has a strong relationship with immigration topics (M1/M7/S2mf), beginning in 1936 and continuing to this day and without interruption. In the 1970s, "African" and "black" started being collocated with religion (S9/S2mf) and community (S5+/O4.3c). The term "black" follows a pattern we already encountered in Table 2: decrease in use in the 1990s and recovery in the last three decades. "Negro", on the other hand, formed linguistic pair with "servant" and "slave" (S7.1-/S2mf) in the 1960s and then disappeared, to be revived in the 2000s in conjunction with the names of African American organizations and buildings, such as the Houston Negro Chamber of Commerce (I2.1/S5+c) and the Cora Anderson Negro Hospital (B3/H1c). Finally, the term "spanish" had no particular connotation throughout the study period, being associated with exploration (M7/S7.1) and colonial architecture (M7/S7.1). Mission also tops the 1970s list, although with the already mentioned misclassification of tag Wanted (X7+).

**Table 6.** Semantic collocate list by decade.

Word	Decade	LL	Tag with Highest LL	Description of Tag
indian	1930s	205.50	E3-/S2mf	Violent, angry/People
	1960s	250.18	E3-/S2mf	Violent, angry/People
	1970s	171.38	G3	Warfare, defense, and the army; weapons
	1980s	109.47	E3-	Violent, angry
	1990s	56.07	G3	Warfare, defense, and the army; weapons
	2000s	80.04	M7	Places
	2010s	51.79	M7	Places
native	1930s	(none)	(none)	(none)
	1960s	(none)	(none)	(none)
	1970s	(none)	(none)	(none)
	1980s	476.59	Z2	Geographical names
	1990s	163.09	Z2	Geographical names
	2000s	186.37	Z2/S2mf	Geographical names/People
	2010s	314.27	Z2/S2mf	Geographical names/People
mexican	1930s	144.08	G3	Warfare, defense, and the army; weapons
	1960s	438.88	G3	Warfare, defense, and the army; weapons
	1970s	311.39	G3	Warfare, defense, and the army; weapons
	1980s	266.41	G3	Warfare, defense, and the army; weapons
	1990s	117.39	G3c	Warfare, defense, and the army; weapons
	2000s	106.94	G3	Warfare, defense, and the army; weapons
	2010s	109.03	G1.2	Politics
german	1930s	32.73	M1/M7/S2mf	Moving, coming, and going/Places/People
_	1960s	101.96	M1/M7/S2mf	Moving, coming, and going/Places/People
	1970s	234.32	M1/M7/S2mf	Moving, coming, and going/Places/People
	1980s	700.23	M1/M7/S2mf	Moving, coming, and going/Places/People
	1990s	557.48	M1/M7/S2mf	Moving, coming, and going/Places/People
	2000s	526.97	M1/M7/S2mf	Moving, coming, and going/Places/People
	2010s	592.81	M1/M7/S2mf	Moving, coming, and going/Places/People
african	1930s	(none)	(none)	(none)
	1960s	(none)	(none)	(none)
	1970s	25.30	S9/S2mf	Religion and the supernatural/People
	1980s	184.65	S9/S2mf	Religion and the supernatural/People
	1990s	513.06	Z2	Geographical names
	2000s	1230.60	Z2	Geographical names
	2010s	1594.93	7.2	Geographical names
black	1930s	(none)	(none)	(none)
DIACK	1960s	(none)	(none)	(none)
	1970s	64.08	S5+/O4.3c	Belonging to a group/Color and color patterns

Table 6. Cont.

Word	Decade	LL	Tag with Highest LL	Description of Tag
	1980s	256.89	S5+/O4.3c	Belonging to a group/Color and color patterns
	1990s	23.41	P1/S2mf	Education in general/People
	2000s	126.42	S5+/O4.3c	Belonging to a group/Color and color patterns
	2010s	205.31	S5+/O4.3c	Belonging to a group/Color and color patterns
negro	1930s	(none)	(none)	(none)
O	1960s	63.76	S7.1-/S2mf	No power/People
	1970s	(none)	(none)	(none)
	1980s	(none)	(none)	(none)
	1990s	(none)	(none)	(none)
	2000s	34.13	I2.1/S5+c	Business: generally/Belonging to a group
	2010s	46.26	B3/H1c	Medicines and medical treatment / Architecture, houses, and buildings
spanish	1930s	64.36	M1/S2mf	Moving, coming, and going/People
•	1960s	167.91	M1/S2mf	Moving, coming, and going/People
	1970s	81.97	X7+	Wanted
	1980s	206.37	M7/S7.1	Places/Power, organizing
	1990s	281.67	M7/S7.1	Places/Power, organizing
	2000s	123.21	M7/S7.1	Places/Power, organizing
	2010s	67.06	M1/S2mf	Moving, coming, and going/People

## 4. Discussion

All commemoration practices are the expression of social forces and vary over time and space [5,18]. Commemoration serves the present by celebrating selected events and people from the past and places and spaces are themselves a narrative medium [27,69]. This dynamic is clearly present in the Texas Official Historical Markers program. In this article, we have chosen to focus on five racial/ethnic terms with high frequency of commemoration, but other groups are also remembered in the Texas markers, usually only locally and for only one or a few decades: "french" (mentioned 312 times), "english" (269), "czech" (267), "korean" (144)", "irish" (139), "swedish" (138), "italian" (101), and "polish+pole" (99). Interestingly, identity groups with few markers are primarily associated with neutral themes like immigration and culture, similarly to "german", and as is the case for German Americans, some of these groups are themselves members of the hegemonic group, which is the likely reason for the neutral feelings. These markers tell a story of migration and settlement, civic engagement, and religion. Moments of self-assertion, such as riots, strikes, mutinies, or civil rights events are rare in the markers' narratives for these groups.

The cases of "indian" and "mexican" in the 1930s and 1960s exemplify the most unfortunate case of derogatory semantics. As white colonists waged wars aimed at expelling native tribes from Texas, 1936 markers in particular offer a one-sided narrative of the story, typically recalling the tragic histories of white women or children murdered during raids and often exaggerating the brutality of Indian warriors [70]. The collocates "hostile Indians" and "savage Indians" build a strong narrative framework that emphasizes emotional hatred and oversimplify the social, economic, and racial factors behind this confrontation. When atrocities are committed against natives they are most often ignored, if not celebrated as heroic acts of defense, according to a mythological narrative of the frontier that justifies violence as a product of the harsh environment the Anglo Texans encountered, together with their purported superiority over other races and a lack of self-doubt that defines their individualism and lawlessness [49]. Another myth that looms large in the collective memory of Texans—the Texas Revolution—has been re-examined in recent years as an attempt by the Anglo Texans of securing chattel slavery and lucrative cotton businesses; this is a narrative that runs counter to the traditional view, which the markers reflect, that disguises the economic motivations of the event by focusing exclusively on a narrative of independence as an act of self-affirmation and heroism [68]. A narrative of independence not only justifies violence, but it sanctifies it by aligning the Texas Revolution to the American Revolutionary War (1775–1783) [5].

Scholars have remarked on the relation between war memorials and nationalism in the United States [3–5,68] and in Texas, too, markers memorialize fallen soldiers and veterans of the Texas Revolution, the Civil War, the Spanish American War, the two world wars, and the Korean and Vietnam wars. This commemoration serves to focus the public's attention on patriotic acts, events, and people, while discouraging and stigmatizing dissenters, "others", "noncitizens", and "enemies".

A term that is conspicuously missing from the list of ethnic and racial terms commemorated is "white", except in the form of "german", "spanish", "french", "english", "czech", "irish", "swedish", and "italian". For comparison, African Americans are grouped into the more general category of "african+black+negro" as a result of the loss of ethnic specificity caused by the characteristics of the slave trade. Asian Americans are, like "whites", memorialized as "korean", "chinese", "japanese", and "vietnamese", but of course these groups came to Texas in significant numbers only much later. Interestingly, Native Americans are uniquely commemorated both as a single undifferentiated group ("indian+native") and by nation ("comanche", "cherokee", "apache", "lipan", "wichita", and the like), in the latter case to distinguish the "good" Indian from the "bad" one [71]. Texas markers tell in large part a story of colonization and of often violent and bloody encounters between different racial and ethnic groups and in this sense to say that the colonizers are "white" is redundant. For instance, the "Site of the McLaurin Massacre" marker reads (emphases added by the authors):

On April 19, 1881, <u>Catherine "Kate" Ringer McLaurin</u> (sometimes McLauren) was with her <u>three small children</u> and 14-year-old <u>Allen Lease</u> in the garden when a band of <u>Lipan Apaches</u> started to plunder her home. Lease, thinking there were pigs in the house, went to investigate the noise and was shot and killed. Catherine was also shot, dying hours later, but her children were unharmed. <u>Maud</u>, age 6, went for help because her father, <u>John McLaurin</u>, was away. <u>Neighbors gave chase for 70 miles before soldiers from Fort Clark took command. Soldiers trailed the party into Mexico, reportedly killing all but two.</u>

Note that only "Lipan Apaches" are identified by their ethnicity and that the word "white" is not needed because the marker assumes (correctly!) the audience already knows that all named individuals are white.

We have already remarked that the collocates of "african" consist in great part of positive terms related to community, religion, school, and children. Although "enslaved African" ranked twentieth in the list, what Hanna and Hodder [21] have noted for Virginia is true also for Texas: its historical markers prefer not to dwell on narratives of slavery, emancipation, the civil rights movement, raids, massacres, and lynchings. To give the THC credit, the agency in 2006 launched the "Undertold Marker" program to assess which topics and stories had not been memorialized, in recognition of the fact that the centennial markers of 1936 had placed some groups—African Americans, Mexican Americans, Native Americans—in an "unflattering or unfortunate context" [46] (p. 60). As a result, the THC has erected more than one hundred Undertold Markers in the ensuing years, often challenging and offering a counterpoint to earlier narratives. However, this is often a recognition of an outcome rather than a reflection on process: recent inscriptions celebrate what African Americans have "achieved" as a result of the civil rights movement, but they omit the protests, crackdown, backlash, and violence that got them there.

## 5. Conclusions

Geographers have adopted the intertextuality idea that all texts write and rewrite each other. This applies to commemoration as well: as the social context changes, so changes who and what are commemorated. The Texas Revolution is an interesting example of these dynamics. In 1936, for the centennial anniversary, markers reflect the state-sanctioned viewpoint that sees "indian" and "mexican" as the counterforce to the founders of the Republic, in a narrative largely fruit of the writings of influential historians—George Pierce Garrison, Eugene C. Barker, Walter Prescott Webb, and T.R. Fehrenbach—that

justified the revolt against the Mexican government and promoted the myth of the frontier and a narrative of individualism steeped in the American tradition. More recently, and galvanized by the civil rights movement, Hispanics, African Americans, Native Americans, and other minorities have started to counter these myths, either by highlighting their groups' contributions to Texas history [72-75] or by accusing Anglo colonists of committing racist crimes [75–77]. Other scholars have emphasized the role of slavery and the cotton trade as motivations for the Texas Revolution [78,79] or have highlighted the atrocities committed by the Anglo forces under the guise of self-defense [80]. This trajectory is partially reflected in the Texas historical markers narrative, with a more positive or at least neutral characterization of minority groups in recent decades, a thematic transition from war to peace, and the opening of the program to contributions from the public. These recent trends have also been observed at the national scale and counterbalance the one-sided narratives of the past, although some researchers have called for more proactive policies and coordinated efforts [7,18]. Changes in the narrative of Texas commemoration are an example of poststructuralist intertextuality, in which a new text challenges outdated modes of interpretation. One remarkable aspect of this new sensibility is to be found in the THC's decision not to change the text of the centennial markers, even when they are known to be inaccurate or problematic. Instead, new markers are placed to counterbalance the narrative of old ones, thereby entering the two narratives in a conversation—an example of intertextuality by the state. This is unusual when it comes to commemoration, because as a rule new perspectives remove the legacy of old ones to promote new values [6,15,16,63]. Interestingly, the THC occasionally edits the text of some markers, but those erected in 1936 are treated as special, not to be touched. As stated in the Texas Centennial Marker Policies [81]:

... The inscriptions for some 1936 markers may be inaccurate, incomplete or confusing. However, because these inscriptions are part of the state's 1936 historic preservation effort and have acquired historical significance in their own right, the THC will not revise or alter 1936 inscriptions. . . .

This echoes T.R. Fehrenbach's sentiment, as expressed in the second edition of his opus magnum, *Lone Star* [49]:

... It has been said that each generation must rewrite history in order to understand it. The opposite is true. Moderns revise history to make it palatable, not to understand it. Those who edit "history" to popular taste each decade will never understand the past—neither the horrors nor glories of which the human race is equally capable—and for that reason, they will fail to understand themselves. The 1968 Lone Star was in some ways highly original. ... I have seen no reason to change this, which makes the current edition an update, not a revision, from the ephemeral perspectives of the nineties.

As Loewen [7] argues, every historical site tells two stories: that of the event that is commemorated and that of the time when a decision was made to commemorate it. Loewen adds a third era: the moment when the public reads the text of the marker. It is relatively easy to eradicate past perspectives, but the THC has decided not to do so. To quote [82] (p. 602), "the antidote to presentist misjudgment is historical understanding". With the bicentennial of the Texas Revolution (2036) in sight, we hope a genuine understanding of race and ethnicity starts from acknowledging the uncomfortable past as it is.

**Author Contributions:** Conceptualization, Y.C.; methodology, Y.C. and A.G.; software, Y.C.; formal analysis, Y.C.; data curation, Y.C.; writing—original draft preparation, Y.C.; writing—review and editing, A.G.; visualization, Y.C. All authors have read and agreed to the published version of the manuscript.

Funding: This research received no external funding.

**Data Availability Statement:** The data presented in this study are available on request from the corresponding author.

## **Conflicts of Interest:** The authors declare no conflict of interest.

## References

1. Bodnar, J. Remaking America: Public Memory, Commemoration, and Patriotism in the Twentieth Century; Princeton University Press: Princeton, NJ, USA, 1992.

- 2. Conzen, K.N.; Gerber, D.A.; Morawska, E.; Pozzetta, G.E.; Vecoli, R.J. The invention of ethnicity: A perspective from the U.S.A. *J. Am. Ethn. Hist.* **1992**, *12*, 3–41.
- 3. Gillis, J.R. Commemorations: The Politics of National Identity; Princeton University Press: Princeton, NJ, USA, 1994.
- 4. Dwyer, O.J.; Alderman, D.H. *Civil Rights Memorials and the Geography of Memory*; The Center for American Places at Columbia College Chicago: Chicago, IL, USA, 2008.
- 5. Foote, K.E. Shadowed Ground: America's Landscapes of Violence and Tragedy, 2nd ed.; University of Texas Press: Austin, TX, USA, 2003.
- 6. Levinson, S. Written in Stone: Public Monuments in Changing Societies; Duke University Press: Durham, UK, 2018.
- 7. Loewen, J.W. Lies across America: What Our Historic Sites Get Wrong, 2nd ed.; The New Press: New York, NY, USA, 2019.
- 8. Vigdor, N.; Victor, D. Over 160 Confederate Symbols Were Removed in 2020, Group Says. In *The New York Times*. Available online: https://www.nytimes.com/2021/02/23/us/confederate-monuments-george-floyd-protests.html (accessed on 4 December 2023).
- 9. Rose-Redwood, R.; Alderman, D.; Azaryahu, M. Geographies of toponymic inscription: New directions in critical place-name studies. *Prog. Hum. Geogr.* **2010**, *34*, 453–470. [CrossRef]
- 10. Cosgrove, D.; Jackson, P. New directions in cultural geography. *Area* **1987**, 19, 95–101.
- 11. Duncan, J.; Duncan, N. (Re)reading the landscape. Environ. Plan. D Soc. Space 1988, 6, 117–126. [CrossRef]
- 12. Jackson, P. Maps of Meaning: An Introduction to Cultural Geography; Routledge: New York, NY, USA, 1989.
- 13. Duncan, J.S. *The City as Text: The Politics of Landscape Interpretation in the Kandyan Kingdom;* Cambridge University Press: Cambridge, UK, 1990.
- 14. Smith, J.M. Text and textuality. In *The International Encyclopedia of Geography*; Richardson, D., Castree, N., Goodchild, M.F., Kobayashi, A., Liu, W., Marston, R.A., Eds.; John Wiley & Sons: Hoboken, NJ, USA, 2017.
- 15. Azaryahu, M. Renaming the past: Changes in "city-text" in Germany and Austria, 1945–1947. Hist. Mem. 1990, 2, 32–53.
- 16. Yeoh, B.S.A. Street-naming and nation-building: Toponymic inscriptions of nationhood in Singapore. Area 1996, 28, 298–307.
- 17. Alderman, D.H. Surrogation and the politics of remembering slavery in Savannah, Georgia (USA). *J. Hist. Geogr.* **2010**, *36*, 90–101. [CrossRef]
- 18. Alderman, D.H. "History by the spoonful" in North Carolina: The textual politics of state highway historical markers. *Southeast. Geogr.* **2012**, *52*, 355–373. [CrossRef]
- 19. Cook, M.R. Textual politics of Alabama's historical markers: Slavery, emancipation, and civil rights. In *Handbook of the Changing World Language Map*; Brunn, S.D., Kehrein, R., Eds.; Springer: Cham, Switzerland, 2018; pp. 1–31.
- 20. Bright, C.F.; Foster, K.N.; Joyner, A.; Tanny, O. Heritage tourism, historic roadside markers and "just representation" in Tennessee, USA. *J. Sustain. Tour.* **2021**, 29, 428–447. [CrossRef]
- 21. Hanna, S.P.; Hodder, E.F. Reading the signs: Using a qualitative geographic information system to examine the commemoration of slavery and emancipation on historical markers in Fredericksburg, Virginia. *Cult. Geogr.* **2015**, 22, 509–529. [CrossRef]
- 22. Gade, D.W. Language, identity, and the scriptorial landscape in Québec and Catalonia. Geogr. Rev. 2003, 93, 429–448. [CrossRef]
- 23. Cox, G.; Giordano, A.; Juge, M. The geography of language shift: A quantitative cemetery study in the Texas Czech community. *Southwest. Geogr.* **2010**, *14*, 3–22.
- 24. Murrieta-Flores, P.; Baron, A.; Gregory, I.; Hardie, A.; Rayson, P. Automatically analyzing large texts in a GIS environment: The registrar general's report and cholera in the 19th century. *Trans. GIS* **2015**, *19*, 296–320. [CrossRef]
- 25. Donaldson, C.; Gregory, I.N.; Taylor, J.E. Locating the beautiful, picturesque, sublime and majestic: Spatially analysing the application of aesthetic terminology in descriptions of the English Lake District. *J. Hist. Geogr.* **2017**, *56*, 43–60. [CrossRef]
- 26. Miranker, M.; Giordano, A. Text mining and semantic triples: Spatial analyses of text in applied humanitarian forensic research. *Digit. Geogr. Soc.* **2020**, *1*, 100005. [CrossRef]
- 27. Azaryahu, M.; Foote, K.E. Historical space as narrative medium: On the configuration of spatial narratives of time at historical sites. *GeoJournal* **2008**, *73*, 179–194. [CrossRef]
- 28. Foote, K.E.; Azaryahu, M. Toward a geography of memory: Geographical dimensions of public memory and commemoration. *J. Political Mil. Sociol.* **2007**, *35*, 125–144.
- 29. Bodenhamer, D.J. Narrating space and place. In *Deep Maps and Spatial Narratives*; Bodenhamer, D.J., Corrigan, J., Harris, T.M., Eds.; Indiana University Press: Bloomington, IN, USA, 2015; pp. 7–27.
- 30. Ryan, M.-L.; Foote, K.; Azaryahu, M. *Narrating Space/Spatializing Narrative: Where Narrative Theory and Geography Meet*; The Ohio State University Press: Columbus, OH, USA, 2016.
- 31. Elwood, S. Mixed methods: Thinking, doing, and asking in multiple ways. In *The SAGE Handbook of Qualitative Geography*; DeLyser, D., Herbert, S., Aitken, S., Crang, M., McDowell, L., Eds.; SAGE: Thousand Oaks, CA, USA, 2010; pp. 94–114.
- 32. Bodenhamer, D.J.; Corrigan, J.; Harris, T.M. Introduction. In *The Spatial Humanities: GIS and the Future of Humanities Scholarship*; Bodenhamer, D.J., Corrigan, J., Harris, T.M., Eds.; Indiana University Press: Bloomington, IN, USA, 2010; pp. 7–15.

33. Giordano, A. GIS&T and the Digital Humanities. In *The Geographic Information Science & Technology Body of Knowledge*; University Consortium for Geographic Information Science (UCGIS): Chesapeake, VA, USA; Available online: https://gistbok.ucgis.org/bok-topics/gist-and-digital-humanities (accessed on 24 December 2022).

- 34. Tretter, E.M. The power of naming: The toponymic geographies of commemorated African-Americans. *Prof. Geogr.* **2011**, *63*, 34–54. [CrossRef]
- 35. Travis, C.; Ludlow, F.; Gyuris, F. Historical Geography, GIScience and Textual Analysis: Landscapes of Time and Place; Springer: Cham, Switzerland, 2020.
- 36. Dittmer, J. Textual and discourse analysis. In *The SAGE Handbook of Qualitative Geography*; DeLyser, D., Herbert, S., Aitken, S., Crang, M., McDowell, L., Eds.; SAGE: Thousand Oaks, CA, USA, 2010; pp. 274–286.
- 37. Kwan, M.P. Feminist visualization: Re-envisioning GIS as a method in feminist geographic research. *Ann. Assoc. Am. Geogr.* **2002**, 92, 645–661. [CrossRef]
- 38. Moretti, F. Distant Reading; Verso: Brooklyn, NY, USA, 2013.
- 39. Rayson, P. From key words to key semantic domains. Int. J. Corpus Linguist. 2008, 13, 519–549. [CrossRef]
- 40. Garside, R.; Smith, N. A hybrid grammatical tagger: CLAWS4. In *Corpus Annotation: Linguistic Information from Computer Text Corpora*; Garside, R., Leech, G., McEnery, A., Eds.; Longman: London, UK, 1997; pp. 102–121.
- 41. Rayson, P. Matrix: A Statistical Method and Software Tool for Linguistic Analysis through Corpus Comparison. Ph.D. Thesis, Lancaster University, Lancaster, UK, 2003.
- 42. Collins, L. How can semantic annotation help us to analyse the discourse of climate change in online user comments? *Linguist*. *Online* **2015**, *70*, 43–60. [CrossRef]
- 43. Virginia Department of Historic Resources. Highway Markers. Available online: https://www.dhr.virginia.gov/programs/highway-markers/ (accessed on 31 August 2023).
- 44. Christian, G. Confessions of a historical marker junkie. *Touchstone* **2005**, 24, 64–70.
- 45. Beeman, C.J.; Utley, D.K. "A gallant cause:" The formative years of the Texas Historical Commission. Sound Hist. 2008, 11, 24–37.
- 46. Brinkman, B. Invisible Texans: Seeking minorities in 100 years of Texas Official Historical Markers. *Touchstone* 2010, 29, 58–65.
- 47. Meinig, D.W. Imperial Texas: An Interpretive Essay in Cultural Geography; University of Texas Press: Austin, TX, USA, 1969.
- 48. Jordan, T.G. A century and a half of ethnic change in Texas, 1836–1986. Southwest. Hist. Q. 1986, 89, 385–422.
- 49. Fehrenbach, T.R. Lone Star: A History of Texas and the Texans, 2nd ed.; Da Capo Press: Boulder, CO, USA, 2000.
- 50. Schoen, H. Monuments Erected by the State of Texas to Commemorate the Centenary of Texas Independence: The Report of the Commission of Control for Texas Centennial Celebrations; The Steck Company: Austin, TX, USA, 1938.
- 51. Texas Historical Commission. Official Texas Historical Marker Policies. Available online: https://www.thc.texas.gov/public/upload/publications/Marker%2520Policies.pdf (accessed on 20 August 2023).
- 52. Stubbs, M. Collocations and semantic profiles: On the cause of the trouble with quantitative studies. *Funct. Lang.* **1995**, 2, 23–55. [CrossRef]
- 53. McEnery, T.; Hardie, A. Corpus Linguistics: Method, Theory, and Practice; Cambridge University Press: Cambridge, UK, 2012.
- 54. Deka, M. The Geography of Farmworker Health: A Mixed-Method Exploratory Analysis of Chronic Disease. Ph.D. Thesis, Texas State University, San Marcos, TX, USA, 2019.
- 55. Chow, T.E.; Choi, Y.; Yang, M.; Mills, D.; Yue, R. Geographic pattern of human mobility and COVID-19 before and after Hubei lockdown. *Ann. GIS* **2020**, 27, 127–138. [CrossRef]
- 56. Kulldorff, M.; Heffernan, R.; Hartman, J.; Assunção, R.; Mostashari, F. A space-time permutation scan statistic for disease outbreak detection. *PLoS Med.* **2005**, *2*, 216–224. [CrossRef]
- 57. Kulldorff, M. A spatial scan statistic. Commun. Stat.-Theory Methods 1997, 26, 1481-1496. [CrossRef]
- 58. Balossi, G. *A Corpus Linguistic Approach to Literary Language and Characterization: Virginia Woolf's The Waves*; John Benjamins: Philadelphia, PA, USA, 2014.
- 59. Martin, B.L. From Negro to Black to African American: The power of names and naming. *Political Sci. Q.* **1991**, *106*, 83–107. [CrossRef]
- 60. Bennett, C. Racial categories used in the decennial censuses, 1790 to the present. Gov. Inf. Q. 2000, 17, 161–180. [CrossRef]
- 61. Humes, K.; Hogan, H. Measurement of race and ethnicity in a changing, multicultural America. *Race Soc.* **2009**, *1*, 111–131. [CrossRef]
- 62. Poyo, G.E.; Hinojosa, G.M. Spanish Texas and borderlands historiography in transition: Implications for United States history. *J. Am. Hist.* **1988**, 75, 393–416. [CrossRef]
- 63. Foote, K.E.; Tóth, A.; Árvay, A. Hungary after 1989: Inscribing a new past on place. Geogr. Rev. 2000, 90, 301–334. [CrossRef]
- 64. Otterstrom, S.M.; Davis, J.A. The uneven landscape of California's historical landmarks. Geogr. Rev. 2016, 106, 28–53. [CrossRef]
- 65. Webb, W.P. The Texas Rangers: A Century of Frontier Defense, 2nd ed.; University of Texas Press: Austin, TX, USA, 2008.
- 66. United States Census Bureau. Explore Census Data. Available online: https://data.census.gov/cedsci/ (accessed on 4 March 2022).
- 67. Dulaney, W.M. African Americans. In *Handbook of Texas Online*; Texas State Historical Association: Austin, TX, USA; Available online: https://www.tshaonline.org/handbook/entries/african-americans (accessed on 10 September 2022).
- 68. Burrough, B.; Tomlinson, C.; Stanford, J. Forget the Alamo: The Rise and Fall of an American Myth; Penguin Books: New York, NY, USA, 2021.

- 69. Lowenthal, D. Past time, present place: Landscape and memory. Geogr. Rev. 1975, 65, 1–36. [CrossRef]
- 70. Sowell, A.J. Early Settlers and Indian Fighters of Southwest Texas; Jones & Co., Printers: Austin, TX, USA, 1900.
- 71. Choi, Y. Patterns of Space, Time, and Theme Inscribed in Texas Official Historical Markers. Ph.D. Thesis, Texas State University, San Marcos, TX, USA, 2023.
- 72. Behnken, B.D. Fighting Their Own Battles: Mexican Americans, African Americans, and the Struggle for Civil Rights in Texas; University of North Carolina Press: Chapel Hill, NC, USA, 2011.
- 73. Buenger, W.L.; De León, A. *Beyond Texas through Time: Breaking Away from Past Interpretations*; Texas A&M University Press: College Station, TX, USA, 2011.
- 74. Boswell, A. Women in Texas History; Texas A&M University Press: College Station, TX, USA, 2018.
- 75. Roland, N. Empire on parade: Public representations of race at the 1936 Texas Centennial Exposition. In *Reassessing the 1930s South;* Cox, K.L., Gardner, S.E., Eds.; Louisiana State University Press: Baton Rouge, LA, USA, 2018; pp. 210–227.
- 76. Marten, J. Texas Divided: Loyalty & Dissent in the Lone Star State 1856–1874; University Press of Kentucky: Lexington, KY, USA, 1990.
- 77. Bills, E.R. The 1910 Slocum Massacre: An Act of Genocide in East Texas; The History Press: Charleston, SC, USA, 2014.
- 78. Campbell, R.B. An Empire for Slavery: The Peculiar Institution in Texas, 1821–1865; Louisiana State University Press: Baton Rouge, LA, USA, 1989.
- 79. Torget, A.J. Seeds of Empire: Cotton, Slavery, and the Transformation of the Texas Borderlands, 1800–1850; University of North Carolina Press: Chapel Hill, NC, USA, 2015.
- 80. Swanson, D.J. Cult of Glory: The Bold and Brutal History of the Texas Rangers; Viking: New York, NY, USA, 2020.
- 81. Texas Historical Commission. Texas Centennial Marker Policies. Available online: https://www.thc.texas.gov/public/upload/forms/texas-centennial-marker-policies.pdf (accessed on 20 August 2023).
- 82. Lowenthal, D. The Past Is a Foreign Country: Revisited; Cambridge University Press: Cambridge, UK, 2015.

**Disclaimer/Publisher's Note:** The statements, opinions and data contained in all publications are solely those of the individual author(s) and contributor(s) and not of MDPI and/or the editor(s). MDPI and/or the editor(s) disclaim responsibility for any injury to people or property resulting from any ideas, methods, instructions or products referred to in the content.