



Article Butterfly Diversity in a Rapidly Developing Urban Area: A Case Study on a University Campus

Sheng-Quan Fang ^{1,2,†}, Yong-Ping Li ^{3,†}, Yue Pan ^{4,5}, Chong-Yun Wang ^{1,2}, Ming-Chun Peng ^{1,2,*} and Shao-Ji Hu ^{4,5,*}

- ¹ Institute of Ecology and Geobotany, Yunnan University, Kunming 650500, China; imclye@mail.ynu.edu.cn (S.-Q.F.); cywang@ynu.edu.cn (C.-Y.W.)
- ² College of Ecology and Environmental Science, Yunnan University, Kunming 650500, China
- ³ School of Agriculture, Yunnan University, Kunming 650500, China; liyp@ynu.edu.cn
- ⁴ Institute of International Rivers and Eco-Security, Yunnan University, Kunming 650500, China; tangerinepan@163.com
- ⁵ Yunnan Key Laboratory of International Rivers and Transboundary Eco-Security, Yunnan University, Kunming 650500, China
- * Correspondence: mchpeng@ynu.edu.cn (M.-C.P.); shaojihu@hotmail.com (S.-J.H.)
- ⁺ These authors contributed equally to this work.

Abstract: University campuses, as small and isolated areas of rapidly growing urban areas, can provide a unique opportunity for urban biodiversity research, conservation, education, and citizen science by monitoring assemblages of butterflies within their areas. We surveyed butterfly biodiversity in a rapidly developing urban area represented by the Chenggong Campus of Yunnan University in southwestern China using the Pollard walk method. In total, 3625 butterfly individuals belonging to 50 species, 35 genera, and six families were recorded in this survey. The results showed that the families Pieridae and Nymphalidae are the families with the highest species richness on the campus, and that the family Riodinidae contained the fewest species. Pieris rapae was the most common species, and seven species assessed by the IUCN Red List were recorded. Butterfly community structure varied across habitats and seasons on campus, and butterfly diversity was higher in spring and autumn than it was in summer and winter, as well as being higher in road habitats than in scenic habitats. Unavoidable urbanisation activities (construction, green space planning, etc.) may have influenced the composition and diversity of butterflies, and conserving urban butterfly diversity requires a balance between urban planning and habitat diversity. Finally, we encourage universities and research institutions to develop butterfly monitoring platforms for citizen scientists to participate in.

Keywords: biodiversity; lepidoptera; urbanisation; recent construction site; citizen science

1. Introduction

Urban biodiversity reflects the complex relationship between cities, organisms, humans, and the environment, which serves as an excellent example of the state of urban ecological balance [1]. Different from traditional biodiversity research, cities need to focus on reconciling economic development with biodiversity conservation, while hoping that biodiversity will also bring economic and social benefits to them in a sustainable manner [2,3]. However, as urban sprawl and urban lifestyle intensifies around the world, primary habitats for wildlife within cities have become scarcer, and the connection between humans and nature is diminishing [4–6]. The loss of positive interactions between humans and nature would not only damage people's cognitive (ecological knowledge) and emotional relationships with nature (emotional connection to nature), but could also affect people's ability to experience, express concern for, benefit from, and take action to protect nature [7,8].



Citation: Fang, S.-Q.; Li, Y.-P.; Pan, Y.; Wang, C.-Y.; Peng, M.-C.; Hu, S.-J. Butterfly Diversity in a Rapidly Developing Urban Area: A Case Study on a University Campus. *Diversity* 2024, *16*, 4. https:// doi.org/10.3390/d16010004

Academic Editor: Andre Victor Lucci Freitas

Received: 17 November 2023 Revised: 17 December 2023 Accepted: 18 December 2023 Published: 21 December 2023



Copyright: © 2023 by the authors. Licensee MDPI, Basel, Switzerland. This article is an open access article distributed under the terms and conditions of the Creative Commons Attribution (CC BY) license (https:// creativecommons.org/licenses/by/ 4.0/). Recent studies have revealed that the impacts of the urban environment on biodiversity can occur on a very small scale, especially in areas with high greenspace coverage [9–11]. Exploring biodiversity on university campuses, smaller and isolated but important patches of urban landscape, has also received increasing attention [12]. Most Asian university campuses have physical boundaries (e.g., walls and fences) and are often viewed by researchers as "private gardens" in the urban area, and biodiversity patterns within campuses are therefore often of interest to some of the "masters (e.g., ecologists and conservationists)" [13,14]. Developing wildlife and community biodiversity experiences on university campuses can provide a unique opportunity for urban biodiversity research, conservation, and education [14,15]. This approach could increase citizens' connection to nature [16], promote their understanding and learning about the environment [17,18], help them gain ideal field experience of collecting biodiversity data while participating in biodiversity conservation at a small scale (their neighbouring environment) [19–21], and ultimately increase their sense of responsibility to protect nature [22–24].

Biodiversity research on Chinese university campuses is relatively limited, with the available ones mainly focusing on plants and birds [14]. Surveys of butterfly diversity in ecosystems are now an important tool with which to facilitate urban green space planning [25], land resource management, and ecosystem restoration [26,27], as well as developing citizen science [28,29]. The Chenggong Campus of Yunnan University is located in the Chenggong District of Kunming, Yunnan Province, China—an area with megabiodiversity where the Kunming-Montreal Biodiversity Framework was agreed upon recently [30]. The campus is covered by large areas of green spaces with a wide spectrum of garden plants, providing various habitats for certain butterflies and phytophagous animals [31]. However, current management such as construction, maintenance, and greening activities have been continuously disturbing the green spaces and secondary vegetation on the campus, affecting the survival and activities of urban-dwelling organisms in this ecosystem, including butterflies [11,32].

Butterflies are a group of conspicuous insects with great aesthetic, cultural, economic, and ecological value [22,33–35]. Furthermore, butterflies are very sensitive to environmental changes and easy to observe and identify in the field. Therefore, they are selected as key biodiversity indicators by many countries [34]. Moreover, when appreciating the charismatic wing patterns and elegant gliding behaviour of butterflies, the emotional bridge between humans and nature could be restored effectively [36–39]. However, such valuable butterfly assets on the university campus have long been neglected by teaching, training, management, and even biodiversity monitoring schemes [14,40–42]. This neglect has already created a substantial knowledge gap in modern biodiversity conservation, hindering effective urban planning and management in this aspect [43].

This research aims to unveil the current species assemblage and diversity of butterflies on a university campus in Kunming, China, and to understand how management and disturbances on the campus interact with butterfly populations and distribution. The findings of this research will firstly compensate for the lack of arthropod indicators on the campus and the missing biodiversity data in large-scale monitoring schemes, while providing eco-friendly methods for the future greening management. Furthermore, carrying out such a survey on the university campus would also increase public attention towards butterfly diversity and conservation among students, which would benefit the future development of citizen science for biodiversity conservation in Kunming.

2. Materials and Methods

2.1. Research Area

The Chenggong Campus of Yunnan University is located in the southeastern part of Kunming, Yunnan Province, China (Figure 1), covering a total area of 309.27 ha. The centre of the campus is located at 102.85° E and 24.83° N, with the highest elevation at 2001 m and the lowest at 1938 m. The overall elevation difference is less than 100 m, and forms a hill towards the middle of the field [44].

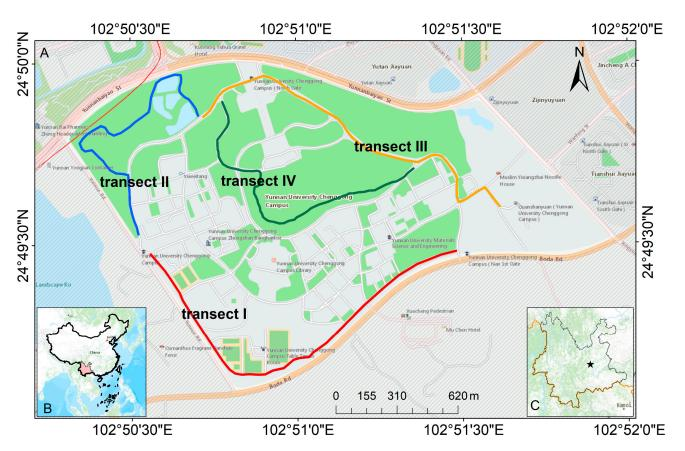


Figure 1. A map of the Chenggong Campus of Yunnan University and the setting of transects. (**A**) Map of the Chenggong Campus of Yunnan University, with green patches for green spaces, grey sections for constructed areas, and white lines for roads. The four transects are drawn in different colours: red for transect I; blue for II; orange for III; and dark green for IV; (**B**) country and province locations where the study area is located (the black border is the Chinese national boundary and the pink area is Yunnan Province; (**C**) the province where the study area is located, with a black asterisk indicating the location of the study area.

The construction of the campus started in 2006 with the conversion of agroecosystems into constructed areas, green spaces, water bodies, and bare land [45]. By 2018, the green spaces on the campus reached 129.13 ha, accounting for 41.75% of the campus' total area, and they are dominated by common urban greening plants, including *Cinnamomum camphora*, *Photinia glomerata*, *Cerasus cerasoides*, *Verbena bonariensis*, *Salvia rosmarinus*, *Lavandula angustifolia*, *Ligustrum japonicum*, *Oxalis debilis*, *Euphorbia peplus*, and *Vicia sepium*.

The area is a typical low-latitude plateau region with a mild climate characterised by small annual and large daily temperature ranges (Figure 2). During the past five years (2018–2022), the average temperature at the Chenggong Campus of Yunnan University has been 15.58 °C, with a maximum temperature of 31.50 °C and a minimum temperature of -5.00 °C. The average temperature in the coldest month (January) was 8.92 °C, while that in the warmest month (July) was 20.39 °C. Rainfall in the area is mainly concentrated between June and September, and the average monthly precipitation is greater than 100 mm. However, February, March, November, and December had much lower precipitation (less than 20 mm) (data sources: WheatA (http://www.wheata.cn (accessed on 20 March 2023)).

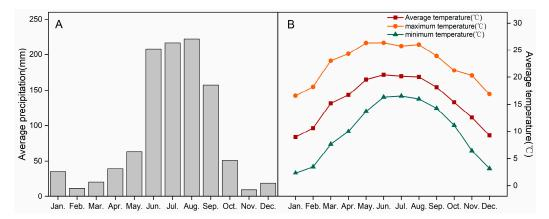


Figure 2. The monthly average precipitation (**A**) and monthly average temperature (**B**) for the past five years (2018–2022) for the area where the Chenggong Campus of Yunnan University is located.

2.2. Definition of Seasons

The definition and change of seasons is important for understanding the temporal dynamics of biodiversity, while biodiversity shifts can also reflect seasonal changes [46]. To better study the dynamics of butterfly diversity on the campus over the course of a year, we referred to *Division of Climatic Seasons* (GB/T 42074-2022) of China Meteorological Administration and Trenberth's climatic division criteria for the northern hemisphere using meteorological methods [47–49]. The survey used the meteorological division of seasons by months, with March to May, June to August, September to November, and December to February being defined as spring, summer, autumn, and winter, respectively.

2.3. Transect Settings

We employed the Pollard walk method to survey transects on the Chenggong Campus of Yunnan University [50,51]. The campus has a limited elevation change and a distinct urbanised character. Accordingly, we set four transects along the internal roads on the campus before the survey. Each transect is 2.5 m wide, and between 1.74 and 2.15 km long (Figure 1, Table 1).

Table 1. Distribution of butterfly monitoring transects and their habitat types on the Chenggong Campus of Yunnan University.

Transect	Start and End Coordinates	Transect Length/m	Elevation Range/m	Habitat Type	Type of Disturbance
I	102.856644, 24.827453 102.841152, 24.827718	2152	1952–1993	Campus road habitat	Human life disturbances: daily travel, physical activity, vehicular traffic, etc.
Ш	102.840729, 24.828334 102.843720, 24.833994	1735	1954–1955	Campus scenic habitat	Green pruning activities, pedestrian viewing, unscheduled building construction, etc.
III	102.843896, 24.833945 102.859606, 24.828714	2050	1955–1994	Campus road habitat	Human life disturbances: daily travel, vehicular traffic, etc.
IV	102.854640, 24.831672 102.844871, 24.834721	1745	1955–2001	Campus scenic habitat	Green pruning activities, pedestrian viewing, unscheduled building construction, etc.

The green spaces on the campus are divided into two types of habitats through four transects (Figure 3). Transects I and III represent the campus road habitat (RH), and the plant composition is mainly roadside trees and green shrubs, including *C. camphora*, *P. glomerata*, *Michelia chapensis*, *Cedrus deodara*, and *Celtis tetrandra*. This habitat plays a major role in student activity and vehicle traffic, and is susceptible to repeated disturbances

from the daily peaks of student activities and traffic before and after classes. Transects II and IV represent the green spaces of the campus scenic habitat (SH), and are dominated by rose gardens, pear orchards, lavender gardens, and artificial scenic water bodies. These areas provide spaces for ornamental, recreational, ecological, and landscape functions, which are mainly disturbed by pedestrians, green maintenance, and unscheduled minor construction. The two types of habitats differ markedly in terms of plant species composition as well as the types and degree of disturbances.




Figure 3. Landscape photos of habitat types. (**A**) Aerial view of a partial campus in a corner of the urban area; (**B**) campus road habitats that are susceptible to repeated disturbances from student activity and vehicle traffic; (**C**) a variety of plants comprising roadside greening; (**D**) a rose garden as a scenic spot; (**E**) a lavender garden on the campus that provides ornamental and recreational functions; (**F**) undeveloped wild land (now converted into green spaces for campus scenery) near the scenic site in 2022.

2.4. Butterfly Observation and Sampling

Multiple persons with interests in butterflies were invited to the observation task through online publicity and volunteer recruitment. Volunteers were led by the organisers through technical training in the field before the actual observation.

The approach was as follows: two persons formed an observation team, with one person carrying out observation and counting and the other recording and collecting specimens that could not be identified in the field. The observer should be a person with capacity in identifying butterflies. The two persons simultaneously maintained a speed of 1–1.5 km/h along the transect while recording the species and number of individuals within a 125 m³ space, i.e., 2.5 m to the left and right of the observer, 5 m in front of them, and 5 m above them. It was important to note that the observers were required not to record the same butterfly repeatedly and any butterflies that flew up from behind. The recorders could use a camera (e.g., Nikon P900s and Canon 80D in this study) to record perching, nectaring butterflies, or net flying ones for identification. Those that could not be identified were counted, collected, and brought back to the laboratory for further identification. The counting criteria and data recording methods followed the Technical Guidelines for Biodiversity Monitoring—Butterflies (HJ 710.9-2014) [52], a standardised and effective method to produce comparative results, as well as to enhance citizen science in the university.

After training, the actual survey was conducted from October 2021 to October 2022, four times a month with a one-week interval between surveys. Each survey was carried out when the weather was sunny, and the wind speed was less than 40 km/h. The

daily observation time was from 9:00 to 17:00, while extremely hot weather in summer was avoided.

2.5. Data Analyses

2.5.1. Species Assemblage and Conservation Status

The data recorded from the transects were imported into Microsoft Excel 2016 for summarisation, and the butterfly species and the number of individuals in different seasons and habitats were classified and organised. These results were visualised using chord diagrams between different butterfly species and seasons or habitats using the packages "circlize" [53] and "statnet" [54] of R 4.2.2 (http://www.r-project.org (accessed on 2 June 2023)) [55].

The conservation status of the butterfly species recorded in this survey was assessed with the IUCN Red List of Threatened Species (http://www.iucnredlist.org (accessed on 15 March 2023)) and *Chinese Species Red List (Volume 3): Invertebrates* [56]. The threatened levels were collated to provide clues for future assessment for the conservation of urban butterflies.

2.5.2. Diversity and Seasonal Dynamics

We used the Hill number, q, to compare the species diversity of butterfly communities on the campus. The Hill number, q (or effective number of species), integrates species richness and relative species abundance and is statistically more rigorous than other diversity indices [57–59]. Specifically, species richness (q = 0) focuses only on the presence or absence of species, counting species equally without considering their abundance. Larger values indicate greater species richness in a community. Shannon diversity (q = 1) is estimated as a proportional count of species abundance, and can be interpreted as the effective number of common species in the community. Simpson diversity (q = 2) is estimated from dominant species counts and reflects the effective number of dominant species in the community [60–62]. In this analysis, the species diversity of butterfly communities was estimated and visualised using 200 bootstrap replications and 95% confidence intervals (CI) using the packages "iNEXT" [63] and "ggplot2" [64] for R 4.4.2 [59,65]. When the confidence intervals (CI) overlaps, there is no statistically significant difference in the diversity index between butterfly communities. Furthermore, nonmetric multidimensional scaling (NMDS) based on Bray–Curtis distance and analysis of similarities (ANOSIM) and in the R package "vegan" [66] were used to assess differences in butterfly community structure between habitats and seasons. The datasets for running R analysis are available from the Supplementary Materials (Table S4).

The species and numbers of individuals of butterflies in different habitats change with the seasons [67]. Such changes in the butterfly community on the campus were visualised using line graphs in Origin 2018 to reflect seasonal changes in different butterfly families.

3. Results

3.1. Species Assemblage and Conservation Status

3.1.1. Species Assemblage

In total, 3625 butterflies were recorded over a cumulative period of 192 h. The sampled butterflies belonged to 50 species of 35 genera in six families (Table 2, Figure 4). Among the six families, Nymphalidae (14 genera and 17 species) and Pieridae (10 genera and 16 species) were the two most speciose families, accounting for 40.0% and 28.6% at the genus level, and 34.0% and 32.0% at the species level, respectively. Families Papilionidae (three genera and eight species) and Lycaenidae (four genera and four species) were far less speciose, while the family Riodinidae was the least (one genus and two species). In terms of the number of individuals, the greatest number of individuals was recorded in family Pieridae, with 2469 individuals, which accounted for 68.1% of the total sampled individuals, including the highest number of individuals, of which the most numerous species was *Ypthima baldus* (351 individuals), with only one individual recorded for *Polyura*

athamas, Dilipa morgiana and *Callerebia polyphemus*. Lycaenidae and Papilionidae comprised 455 and 110 individuals, respectively; the highest number of individuals were *Lampides boeticus* (297 individuals) and *Graphium cloanthus* (71 individuals), respectively. The lowest number recorded was in the family Riodinidae, with only six individuals (0.2%) of *Dodona durga* (four individuals) and *Dodona ouida* (two individuals).

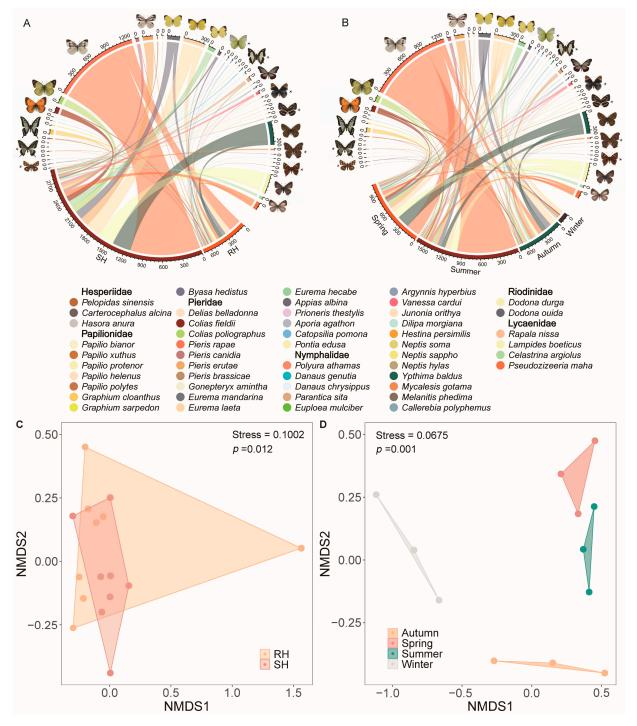


Figure 4. Habitat (**A**) and seasonal (**B**) associations of 3625 individuals of 50 butterfly species on the Chenggong Campus of Yunnan University, and nonmetric multidimensional scaling (NMDS) ordination of all sampling units indicating the relative differences in butterfly community composition

between habitats (**C**) and seasons (**D**). The presence of a link implies the distribution of that butterfly in a certain season or habitat. The width of the link between the butterfly species and each season or habitat shows the number of butterflies that were sampled in the associated season or habitat. The numbers in the upper half of the circle indicate the number of individuals of each butterfly species. The numbers in the lower half of the circle indicate the number of individuals sampled in each season or habitat. Abundant and rare (asterisk) species are shown through specimen photos. RH, road habitat; SH, scenic habitat. Spring, March to May; Summer, June to August; Autumn, September to November; Winter, December to February of the next year. Significance level: p < 0.05.

Family	No. of Genera	Percentage	No. of Species	Percentage	No. of Individuals	Percentage
Hesperiidae	3	8.6	3	6.0	10	0.3
Papilionidae	3	8.6	8	16.0	110	3.0
Pieridae	10	28.6	16	32.0	2469	68.1
Nymphalidae	14	40.0	17	34.0	575	15.9
Riodinidae	1	2.9	2	4.0	6	0.2
Lycaenidae	4	11.4	4	8.0	455	12.6
Total	35	100	50	100	3625	100

Table 2. The composition and proportion of butterfly communities in the family, genera, species, and individuals at the Chenggong Campus of Yunnan University.

3.1.2. Species Diversity

Our analysis showed that the family Nymphalidae (17.0 \pm 5.4) had the greatest species richness, followed by family Pieridae (16.0 \pm 0.4), while family Riodinidae had the lowest species richness (2.0 \pm 0.2). Both Shannon and Simpson diversity indices reached the highest in family Pieridae followed by family Nymphalidae, with the lowest in family Riodinidae. However, the remaining families differed in Shannon and Simpson diversity indices. Specifically, the order of Shannon diversity index values was Pieridae > Nymphalidae > Papilionidae > Hesperiidae > Lycaenidae > Riodinidae, and that of Simpson diversity index was Pieridae > Nymphalidae > Riodinidae = Nymphalidae > Riodinidae = Nymphalidae > Riodinidae = Nymphalidae = Nymphali

Table 3. Differences in species richness, Shannon diversity, and Simpson diversity between different families of butterfly species within the Chenggong Campus of Yunnan University (Mean \pm SE).

Diversity Index	Species Richness	Shannon Diversity	Simpson Diversity
Hesperiidae	3.0 ± 0.5	2.6 ± 0.5	2.4 ± 0.6
Papilionidae	8.0 ± 1.4	3.4 ± 0.4	2.2 ± 0.2
Pieridae	16.0 ± 0.4	5.4 ± 0.1	3.2 ± 0.1
Nymphalidae	17.0 ± 5.4	4.6 ± 0.3	2.5 ± 0.2
Riodinidae	2.0 ± 0.2	1.9 ± 0.3	1.8 ± 0.4
Lycaenidae	4.0 ± 0.5	2.4 ± 0.1	2.0 ± 0.1

3.1.3. Conservation Status of Surveyed Species

The IUCN Red List Global Assessment included seven butterfly species found on the Chenggong Campus of Yunnan University, all of which were assessed as being of the Least Concern (LC) (Table 4), while the remaining 43 butterfly species are Not Evaluated (NE) as of yet. In comparison, the Regional Assessment of *Chinese Species Red List (Volume 3): Invertebrates* recorded three threatened species, including two Near-Threatened (NT) species, *Prioneris thestylis* and *Dilipa morgiana*, and one Vulnerable (VU) species, *Byasa hedistus*, recorded on the campus (Table 4); the remaining species are also Not Evaluated (NE) as of yet.

Family	Species	IUCN Global	China Species Red List
Papilionidae	Graphium sarpedon	LC	LC
	Byasa hedistus	LC	VU
Pieridae	Prioneris thestylis	NE	NT
	Eurema hecabe	LC	LC
Nymphalidae	Dilipa morgiana	NE	NT
	Junonia orithya	LC	LC
	Danaus chrysippus	LC	LC
	Vanessa cardui	LC	LC
Lycaenidae	Lampides boeticus	LC	LC

Table 4. List of butterfly species surveyed at the Chenggong Campus of Yunnan University that are evaluated in the IUCN Red List Global or *Chinese Species Red List*.

Note: LC, Least Concern; NT, Near-Threatened; VU, Vulnerable; NE, Not Evaluated.

3.2. Spatial Variation in Butterfly Community

3.2.1. Species Assemblage and Habitat Associations

Briefly, 39 species (717 individuals) were recorded in the road habitats, while 43 species (2908 individuals) were recorded in scenic habitats (Figure 4A, Table S2). *Pieris rapae* was the most abundant butterfly species in both habitat types, with 196 and 1112 individuals recorded, respectively. *Eurema laeta*, *E. mandarina*, and *Ypthima baldus* were also abundant in road habitats along with *P. rapae*. *Hasora anura*, *Pelopidas sinensis*, *Papilio protenor*, *Colias polyphemus*, and *Dodona durga*, which were only recorded in road habitats. In scenic habitats, *Y. baldus* (293 individuals), *Lampides boeticus* (257 individuals), and *E. laeta* (234 individuals) were among the most abundant species following *P. rapae*. Eleven species of butterflies were only recorded in scenic habitats, namely *Danaus chrysippus* (33 individuals), *Mycalesis gotama* (22 individuals), *P. brassicae* (16 individuals), *Delias belladonna* (4 individuals), *Melanitis phedima* (3 individuals), *Euploea mulciber* (2 individuals), *B. hedistus* (1 individual), *Hestina persimilis* (2 individuals), *Polyura athamas* (1 individual), *D. morgiana* (1 individual), and *Rapala nissa* (1 individual). Furthermore, NMDS analysis based on the Bray–Curtis distance matrix showed differences in butterfly community structure between road habitats and scenic habitats and scenic habitats on the university campus (stress = 0.1002; *p* = 0.012. Figure 4C).

Photographic records showed that butterflies on the campus tend to rest on bushes, greening trees, or open spaces along roads. Flowers, either planted or wild, along roadsides are good nectar sources for butterflies. Gardens or water puddles near artificial water in scenic habitats are important areas for butterflies, providing environments for nectaring or puddling (Figure 5).

3.2.2. Differences in Habitat Diversity

Based on actual observed sample sizes, it is clear that there was no significant difference in species richness between scenic habitats (SH) and road habitats (RH). However, butterfly richness within both habitats was not saturated, and species richness would increase to some extent if there were additional observations (Figure 6A). In contrast, the Shannon and Simpson diversity curves both show that species richness in road habitats are significantly higher than those in scenic habitats (Figure 6B,C).




Figure 5. Field photographic records of adult butterflies on the Chenggong Campus of Yunnan University. (**A**) *Hasora anura* visiting *Verbena bonariensis;* (**B**) *Carterocephalus alcina* resting on *Lavandula angustifolia;* (**C**) *Graphium cloanthus* puddling in the wetlands beside the artificial lake; (**D**) *Papilio xuthus* resting on the leaves of *Cornus capitata,* a street tree; (**E**) *Appias albina* resting on *Ligustrum japonicum,* a greening shrub; (**F**) *Pontia edusa* nectaring on *Lavandula angustifolia;* (**G**) *Junonia orithya* puddling on earth; (**H**) *Hestina persimilis* puddling on earth beside the artificial lake; (**I**) *Dodona ouida* resting on the leaves of *Photinia glomerata,* a street tree; (**J**) *Dodona durga* resting alongside the road; (**K**) *Pseudozizeeria maha* nectaring on *Bidens pilosa;* (**L**) *Lampides boeticus* spreading its wings to bask while nectaring on *Crassocephalum rubens*.

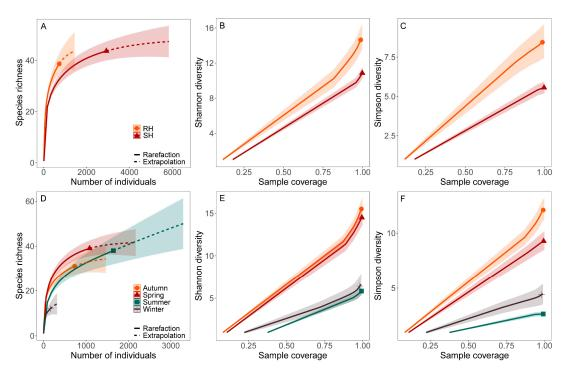


Figure 6. Estimated species richness, Shannon diversity, and Simpson diversity in different habitat types (**A**–**C**) and different seasons (**D**–**F**) through a sparse (solid curve), extrapolated (dashed curve) and corresponding 95% confidence interval (shaded area) based on the integrity of sample collection coverage. When the confidence intervals overlap, there is no statistically significant difference in the diversity index between the two habitats or seasons.

3.3. Temporal Variation in Butterfly Community

3.3.1. Species Assemblage and Seasonal Associations

The distribution and NMDS of butterfly species in different seasons showed that butterflies are active throughout the year on the Chenggong Campus of Yunnan University, and there were significant differences in butterfly community structure between seasons (stress = 0.0675, p = 0.001, Figure 4B,D, Table S2). Twelve species of butterflies were recorded in all four seasons, namely P. rapae, P. erutae, E. laeta, E. hecabe, E. mandarina, C. poliographus, C. fieldii, Vanessa cardui, L. boeticus, Pseudozizeeria maha, and Junonia orithya. In total, 1086 butterflies of 39 species were recorded in the spring, with the highest number of individuals being represented by P. rapae (223 individuals), followed by Y. baldus (205 individuals) and L. boeticus (117 individuals). Appias albina (44 individuals), B. hedistus (1 individual), and D. morgiana (1 individual) were only recorded in spring. In the summer season, 1646 butterflies of 38 species were recorded, and P. rapae (989 individuals) also reached the peak number, followed by L. boeticus (115 individuals). H. anura, P. sinensis, P. protenor, C. polyphemus, and R. nissa were only recorded in the summer, and they had less than five individuals. In autumn, the recorded butterflies totalled 733 individuals of 31 species, with E. laeta (101 individuals) being the dominant species. D. genutia (10 individuals), M. phedima (3 individuals), and P. athamas (1 individual) were only recorded in autumn. Only 160 butterflies of 12 species were recorded during the winter season. E. laeta (67 individuals) remained the dominant species, while Colias fieldii (20 individuals), P. rapae (19 individuals), and C. poliographus (15 individuals) were also more active. P. maha, D. chrysippus, and V. cardui were only recorded once during this season.

3.3.2. Differences in Seasonal Diversity

No significant statistical difference was detected in species richness between spring, summer, and autumn, despite the superficial differences between observation numbers. However, species richness in winter was significantly lower than that in the other seasons.

Species richness in summer and winter is not yet saturated and tends to increase (Figure 6D). Shannon diversity was significantly higher in spring and autumn than in summer and winter. However, there was neither a significant difference in Shannon diversity between spring and autumn, nor was there one between summer and winter. Simpson diversity was predicted to be the highest in autumn, followed by spring and winter, but the lowest

3.3.3. Temporal Dynamics of Butterfly Communities

in summer. Simpson diversity varied significantly between seasons.

The number of individuals and species of different butterfly families on the Chenggong Campus of Yunnan University showed variation between seasons (Figure 7). Family Pieridae had more individuals than the other families in each season, and showed a unimodal pattern with a peak in summer. The family Nymphalidae showed a bimodal pattern, with higher numbers of individuals in spring and autumn than those in the summer and winter. The number of individuals in the families Papilionidae and Lycaenidae showed a left-skewed distribution, which was the highest in spring but declined in other seasons. For the number of species, families Pieridae and Papilionidae reached their highest level in spring, and then gradually decreased in other seasons, and family Papilionidae was not observed in winter. The number of species in families Nymphalidae and Riodinidae showed a bimodal pattern, with the highest peaks in spring and autumn. The species of families Hesperiidae and Lycaenidae showed a smaller unimodal pattern and reached their peaks in summer.

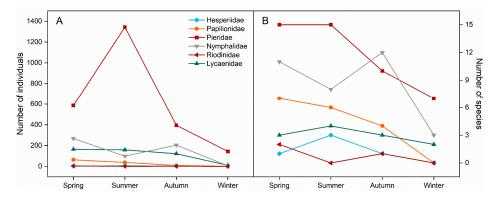


Figure 7. Dynamics of the number of individuals (**A**) and species (**B**) of different families of butterfly taxa in the Chenggong campus of Yunnan University in response to seasonal changes.

4. Discussion

4.1. Status of Urban/Campus Butterfly Composition

The capital city of Yunnan Province, Kunming, is not only rich in biodiversity but is also facing accelerating urbanisation due to the demands of development [68]. In this study, 50 species of butterflies belonging to 35 genera in six families were observed in a recently built university campus of Kunming, which is higher than the number of species in other Chinese universities (e.g., Southwest Forestry University [69], Jiangxi Normal University [70], Chongqing University [71], and Huaibei Normal University [72]). However, the number of butterfly species in this campus tended to be lower than that in other parts of Kunming City (e.g., Xishan Hill [73], Huanglong Qing Village [69], and Kunming city park [74]). Despite the differences in sampling time, the results of these studies showed one thing in common: families Pieridae and Nymphalidae were dominant in urban butterfly communities, and species of the family Riodinidae were also low in richness as it is the smallest butterfly family in Kunming. In addition to Kunming, butterfly surveys conducted in Wenshan [75] and Xichou of Yunnan Province [76], Huaxi of Guizhou Province [77], Taizhou of Zhejiang Province [78], Shenzhen of Guangdong Province [79], and Beijing City [80–82] showed similar trends, including that the composition of butterfly species varies due to geographical location and habitat type, but overall, families Pieridae and Nymphalidae had the greatest richness in urban areas.

At the species level, the majority of butterflies with IUCN threatened categories, such as *Byasa hedistus*, *Prioneris thestylis*, and *Dilipa morgiana*, are only occasionally observed in urban areas, even in urban parks with higher green coverage [74,83]. This may be due to their special habitat requirements and lower tolerance to human activities [84–86]. More data are required to assess the status of these taxa, including NE taxa in the future [87]. In comparison, species such as *Pieris rapae* are dominant not only in Kunming, but also in most other Chinese cities [88]. Similar species such as *Colias fieldii*, *C. poliographus*, *P. erutae*, *Eurema hecabe*, *Ypthima baldus*, *Pseudozizeeria maha*, and *Lampides boeticus* can always be found in other cities of China, with different degrees of dominance, indicating their tolerance to human activities [89].

Urban butterfly communities are usually composed of species that are adapted to the urban environment with higher mobility and lower habitat specificity [90–92]. However, with the rapid rate of urbanisation and increasing population, suitable habitats for butterflies will gradually contract, and the urban butterfly community may also face the problems of habitat degradation [93].

4.2. Urban/Campus Disturbance and Butterfly Diversity

Our analyses based on rarefaction and extrapolation revealed that butterfly species richness is highest in spring, but does not reach saturation in summer and winter. It reached its peak in summer only after the number of observations doubled. One possible explanation is that Yunnan University is located in the Central Yunnan Plateau, where a typical subtropical plateau monsoon climate prevails [94,95]. In winter, when most butterflies diapause stages as larvae or pupae, the lowest observation of adults appeared. As spring temperature rose, the activity of adult butterflies also increased and gradually reached its peak. However, during summer, the adult abundance declines again in most bivoltine or multivoltine species, since the first brood finishes their life history while the second brood is still in its immature stages [73]. Another possibility that the difference in suitability in urban habitats between different seasons is because some species may escape to nearby wild habitats to avoid an unfavourable environment in certain seasons [96–98]. Due to the presence of an urban heat island, higher winter temperature in urban areas could benefit certain butterflies. However, in summer, higher urban temperature may force butterflies to migrate to nearby, more hospitable suburban regions [99,100].

The results showed that the diversity indices (Shannon diversity and Simpson diversity) of the campus road habitat (RH) were higher than those of the scenic habitat (SH). On the one hand, weak disturbance and abundant flowering plants in areas with human activities can result in higher butterfly diversity [101,102]. However, the flora within the urban scenic habitat consists mainly of larger areas of ornamental plants, which are prone to management disturbances from ornamental demands (e.g., branch cutting, re-arrangements, and seasonal change) [82,103,104]. Moreover, scenic habitats are scattered (fragmented) in the campus landscape; species with higher dispersal capabilities, such as Pieris rapae, Colias fieldii, C. poliographus, and Lampides boeticus, could survive and dominate in similar urban areas or highly fragmented environments [10,90,105,106]. Furthermore, like that in the campus, urban green space management often leads to the unnecessary use of pesticides, which harms butterfly populations in these areas (Figure 8) [107,108]. Rational pesticide usage is therefore critical for sustainable urban development. On the other hand, Saarinen et al. found that butterflies and day-flying moths primarily inhabit the edges of open roads due to the availability of food and habitat provided by roadside green spaces [109]. Furthermore, roadside green spaces act as the ecotone for various habitats, playing an important role in species migration and settlement, leading to more opportunities to observe adult butterflies [109]. Several studies of insect diversity in urban areas (city parks, campuses, etc.) of China have shown that the improvement of the quality of green spaces (higher plant species richness and flower density) and the use of attractive native flowering plants can help reduce the negative effects of city expansion on pollinator diversity [14,82,88,110–112]. Therefore, treating urban scenic spots and roads as 'hotspots'



for insect conservation and properly managing green spaces within them could be an effective way to benefit the survival of urban butterfly species [113,114].

Figure 8. Examples of butterflies living in rapidly developing and frequently managed areas and green space on the Chenggong Campus of Yunnan University. (**A**) A larva of *Parantica sita* feeding on *Cynanchum* sp., which clings to *Pyracantha fortuneana* as greening shrubs; (**B**) management personnel spraying pesticides on a lawn; (**C**) Yunshan Hill as an unmanaged green space on the campus in May 2021; (**D**) the removal of vegetation on Yunshan Hill due to construction in July 2022.

Warren et al. suggested that the reasons for butterfly decline are similar in most European countries; habitat loss, degradation, and chemical pollution are the most commonly blamed factors [115]. In its course of rapid development over the past three decades, China may also have experienced similar situations. Construction, green space planning, and denser traffic networks would likely affect urban butterfly diversity and conservation [12,115]. Therefore, to enhance the conservation of urban butterflies, a certain proportion of primary vegetation and wild spaces in urban areas with local plant species is extremely necessary [79,116].

4.3. Citizen Science and Butterfly Biodiversity

Besides the 50 species of butterflies recorded from the transect survey, 26 additional species were observed on the campus through citizen science data collection (Figure 9, Table S1), reflecting the limitation to surveying efforts carried out by the research team alone within transects. Like biodiversity research in the wild, urban biodiversity research also requires an enormous workload to form solid background information; however, it is far from sufficient to have academic researchers work alone. To solve this limitation, citizen science is essential for investigating urban butterfly diversity on different scales [117]. Citizen science is a powerful approach to biodiversity, and many people can engage in future biodiversity conservation efforts [118]. Through citizen science projects, non-academic volunteers can assist scientists in collecting more data in a much longer time span and on a much larger geographical scale, which can also increase their knowledge and understanding of the biodiversity around them [119]. In the long term, the findings of these projects will not only contribute to biodiversity research, but also make conservation policies more efficient and accurate [118,120–122].



Figure 9. Photographs of a pupa and adults of butterflies recorded on the Chenggong Campus of Yunnan University by citizen science. (**A**) A pupa of *Polyura dolon* hanging on a camphor tree used as a roadside tree, photographed by Zhen-Bang Xu; (**B**) *Hasora vitta* visiting *Abelia* × *grandiflora* as a greening shrub along the roadside, photographed by Zhen-Bang Xu; (**C**) *Hestina nama* captured beside the greenhouse on the campus, photographed by Shi-Hao Lai; (**D**) *Tirumala septentrionis* visiting *Euryops pectinatus* as a greening shrub along the roadside, photographed by Rui-Cheng Xu.

Although citizen science in China has only started in recent years, a good start has been made in bird and plant monitoring. The China Birdwatching Record Centre (https://www.birdreport.cn (accessed on 7 June 2023)), Plant Science Data Center (https://www.plantplus.cn (accessed on 7 June 2023)), and the AiPlant smartphone app have been widely used in China [123–126]. However, there is still a large gap in citizen science for insect monitoring. Butterflies are one of the important environmental indicators; however, the monitoring of butterflies has not been effectively employed throughout the country [22,127], apart from the official "China BON-Butterflies" implemented by academia [128]. Establishing a monitoring network involving citizen science would be of great value for butterfly diversity research in China, as it would not only serve academia, but also benefit naturalists, ecologists, and conservationists [129].

5. Conclusions

Our research shows that on a university campus in a rapidly developing urban area, species of families Pieridae and Nymphalidae still maintain higher activity, and the campus is also a good overwintering refugium for some butterfly species. Butterfly community structure varies across habitats and seasons on campus. Campus road habitats have much higher butterfly diversity than scenic green spaces do, and butterfly diversity is higher in spring and autumn than in summer and winter. We encourage universities and research institutions to develop butterfly monitoring platforms for citizen scientists to participate in, which will be important for improving the efficiency of butterfly conservation in China.

Supplementary Materials: The following supporting information can be downloaded at https://www. mdpi.com/article/10.3390/d16010004/s1. Table S1. List of butterflies in Chenggong Campus of Yunnan University (Up to October 2022); Table S2. Butterfly species and their abundance in the Chenggong Campus of Yunnan University in different seasons and habitats; Table S3. Diversity dataset after running it with the iNEXT model; Table S4. Raw datasets for R analysis; Code S1. R code for analysis and visualisation. Author Contributions: Conceptualisation, S.-Q.F., Y.-P.L. and S.-J.H.; methodology, S.-Q.F., Y.-P.L. and S.-J.H.; software, S.-Q.F.; formal analysis, Y.-P.L., C.-Y.W. and M.-C.P.; resources and investigation, S.-Q.F. and Y.P.; data curation, S.-Q.F. and Y.P.; writing—original draft preparation, S.-Q.F. and Y.-P.L.; writing—review and editing, Y.-P.L., M.-C.P. and S.-J.H.; visualisation, S.-Q.F.; supervision, Y.-P.L., M.-C.P. and S.-J.H.; project administration, S.-J.H.; funding acquisition, S.-Q.F. and S.-J.H. All authors have read and agreed to the published version of the manuscript.

Funding: This research was funded by the Postgraduate Research and Innovation Foundation of Yunnan University (2021Y415), and the Academician (Expert) Working Station (202305AF150037) of the Yunnan Province Science and Technology Department.

Institutional Review Board Statement: Not applicable.

Data Availability Statement: The data presented in this study are available in the article/Supplementary Materials.

Acknowledgments: The authors would especially like to thank Zhen-Bang Xu (Guangxi Institute of Botany, Chinese Academy of Sciences, Guilin, China) for teaching and helping with butterfly surveys and biodiversity conservation theory, and Dan Luo, Yu-Ting Chen, Shuang-Feng Hang, Rong Hu, Shao-Yu Zhang, Fu-Rong He and Rui-Cheng Xu for assistance with fieldwork and data collection. We thank Shi-Hao Lai for providing some important references, and Run-Ze Jiang, Shuang-Feng Hang and Rong Hu for helping with the preparation of some specimens. Finally, we would also like to thank Adam M. Cotton (Chiang Mai, Thailand) for improving the earlier drafts of this article, and the reviewers for their valuable comments.

Conflicts of Interest: The authors declare no conflicts of interest.

References

- 1. Shrestha, M.; Garcia, J.; Thomas, F.; Howard, S.; Chua, J.; Tscheulin, T.; Dorin, A.; Nielsen, A.; Dyer, A. Insects in the City: Does Remnant Native Habitat Influence Insect Order Distributions? *Diversity* **2021**, *13*, 148. [CrossRef]
- Park, S.C.; Han, B.H. Using the City Biodiversity Index as a Method to Protect Biodiversity in Korean Cities. *Sustainability* 2021, 13, 11284. [CrossRef]
- Parker, S.S. Incorporating critical elements of city distinctiveness into urban biodiversity conservation. *Biodivers. Conserv.* 2015, 24, 683–700. [CrossRef]
- Haddad, N.M.; Brudvig, L.A.; Clobert, J.; Davies, K.F.; Gonzalez, A.; Holt, R.D.; Lovejoy, T.E.; Sexton, J.O.; Austin, M.P.; Collins, C.D.; et al. Habitat fragmentation and its lasting impact on Earth's ecosystems. *Sci. Adv.* 2015, 1, e1500052. [CrossRef] [PubMed]
- Lacoeuilhe, A.; Prévot, A.; Shwartz, A. The social value of conservation initiatives in the workplace. *Landsc. Urban Plan.* 2017, 157, 493–501. [CrossRef]
- Simkin, R.D.; Seto, K.C.; McDonald, R.I.; Jetz, W. Biodiversity impacts and conservation implications of urban land expansion projected to 2050. Proc. Natl. Acad. Sci. USA 2022, 119, e2117297119. [CrossRef]
- Bashan, D.; Colléony, A.; Shwartz, A. Urban versus rural? The effects of residential status on species identification skills and connection to nature. *People Nat.* 2021, 3, 347–358. [CrossRef]
- 8. Chawla, L. Childhood nature connection and constructive hope: A review of research on connecting with nature and coping with environmental loss. *People Nat.* 2020, *2*, 619–642. [CrossRef]
- 9. Di Cecco, G.; Barve, V.; Belitz, M.; Stucky, B.; Robert, G.; Hurlbert, A. Observing the Observers: How Participants Contribute Data to iNaturalist and Implications for Biodiversity Science. *BioScience* **2021**, *71*, 1179–1188. [CrossRef]
- 10. Rochat, E.; Manel, S.; Deschamps-Cottin, M.; Widmer, I.; Joost, S. Persistence of butterfly populations in fragmented habitats along urban density gradients: Motility helps. *Heredity* **2017**, *119*, 328–338. [CrossRef]
- Weisser, W.W.; Hensel, M.; Barath, S.; Culshaw, V.; Grobman, Y.J.; Hauck, T.E.; Joschinski, J.; Ludwig, F.; Mimet, A.; Perini, K.; et al. Creating ecologically sound buildings by integrating ecology, architecture and computational design. *People Nat.* 2023, 5, 4–20. [CrossRef]
- Zambrano, L.; Aronson, M.F.J.; Fernandez, T. The Consequences of Landscape Fragmentation on Socio-Ecological Patterns in a Rapidly Developing Urban Area: A Case Study of the National Autonomous University of Mexico. *Front. Environ. Sci.* 2019, 7, 152. [CrossRef]
- Chandler, M.; See, L.; Buesching, C.D.; Cousins, J.A.; Gillies, C.; Kays, R.W.; Newman, C.; Pereira, H.M.; Tiago, P. Involving Citizen Scientists in Biodiversity Observation. In *The GEO Handbook on Biodiversity Observation Networks*; Walters, M., Scholes, R.J., Eds.; Springer International Publishing: Cham, Switzerland, 2017; pp. 211–237. [CrossRef]
- 14. Liu, J.; Zhao, Y.; Si, X.; Feng, G.; Slik, F.; Zhang, J. University campuses as valuable resources for urban biodiversity research and conservation. *Urban For. Urban Green.* **2021**, *64*, 127255. [CrossRef]
- 15. Moerman, D.E.; Estabrook, G.F. The botanist effect: Counties with maximal species richness tend to be home to universities and botanists. *J. Biogeogr.* **2006**, *33*, 1969–1974. [CrossRef]

- 16. Bagnolini, G.; Da Costa, G.; Gerino, M.; Mathias, R.; Cecile, T. *Multidisciplinarity for Biodiversity Management on Campus through Citizen Sciences*; IEEE: San Francisco, CA, USA, 2017. [CrossRef]
- 17. Nautiyal, S. Plant Biodiversity and Its Conservation in Institute for Social and Economic Change (ISEC) Campus, Bangalore: A Case Study. J. Biodivers. 2011, 2, 9–26. [CrossRef]
- Wan, H.; Lin, Z.; Wu, M.; Zhang, M.; He, H.; Wu, C.; Xu, N.; Ma, Z. Realization of a Controlled Campus Ecosystem. *Acta Ecol. Sin.* 2015, 35, 7172–7181. [CrossRef]
- 19. Callaghan, C.T.; Poore, A.G.B.; Hofmann, M.; Roberts, C.J.; Pereira, H.M. Large-bodied birds are over-represented in unstructured citizen science data. *Sci. Rep.* **2021**, *11*, 19073. [CrossRef]
- Garcia-Cegarra, A.M.; Toro, F.; Gonzalez-Borasca, V. Citizen science as a tool to assess cetacean diversity in the Atacama Desert coast. *Ocean. Coast. Manag.* 2021, 213, 105858. [CrossRef]
- 21. Guthula, V.B.; Shrotriya, S.; Nigam, P.; Goyal, S.P.; Mohan, D.; Habib, B. Biodiversity significance of small habitat patches: More than half of Indian bird species are in academic campuses. *Landsc. Urban Plan.* **2022**, *228*, 104552. [CrossRef]
- Wang, W.L.; Suman, D.O.; Zhang, H.H.; Xu, Z.B.; Ma, F.Z.; Hu, S.J. Butterfly Conservation in China: From Science to Action. Insects 2020, 11, 661. [CrossRef]
- Wintle, B.A.; Kujala, H.; Whitehead, A.; Cameron, A.; Veloz, S.; Kukkala, A.; Moilanen, A.; Gordon, A.; Lentini, P.E.; Cadenhead, N.C.R.; et al. Global synthesis of conservation studies reveals the importance of small habitat patches for biodiversity. *Proc. Natl. Acad. Sci. USA* 2019, 116, 909–914. [CrossRef] [PubMed]
- Zhang, H.H.; Wang, W.L.; Yu, Q.; Xing, D.H.; Xu, Z.B.; Duan, K.; Zhu, J.Q.; Zhang, X.; Li, Y.P.; Hu, S.J. Spatial Distribution of Pollinating Butterflies in Yunnan Province, Southwest China with Resource Conservation Implications. *Insects* 2020, 11, 525. [CrossRef] [PubMed]
- Lepczyk, C.A.; Aronson, M.F.J.; Evans, K.L.; Goddard, M.A.; Lerman, S.B.; MacIvor, J.S. Biodiversity in the City: Fundamental Questions for Understanding the Ecology of Urban Green Spaces for Biodiversity Conservation. *BioScience* 2017, 67, 799–807. [CrossRef]
- 26. Kremer, P.; Hamstead, Z.; Haase, D.; McPhearson, T.; Frantzeskaki, N.; Andersson, E.; Kabisch, N.; Larondelle, N.; Rall, E.L.; Voigt, A.; et al. Key insights for the future of urban ecosystem services research. *Ecol. Soc.* **2016**, *21*, 29. [CrossRef]
- Ouin, A.; Holland, G.J.; Tessier, M.; Clarke, R.H.; Bennett, A.F. Do butterfly communities benefit from woodland restoration in rural environments? A landscape perspective from south-eastern Australia. *Restor. Ecol.* 2022, 30, e13478. [CrossRef]
- 28. Hajibayova, L.; Coladangelo, L.P.; Soyka, H.A. Exploring the invisible college of citizen science: Questions, methods and contributions. *Scientometrics* **2021**, *126*, 6989–7003. [CrossRef]
- 29. Oberhauser, K.; LeBuhn, G. Insects and plants: Engaging undergraduates in authentic research through citizen science. *Front. Ecol. Environ.* **2012**, *10*, 318–320. [CrossRef]
- Lehmann, I. Inspiration from the Kunming-Montreal Global Biodiversity Framework for SDG 15. Int. Environ. Agreem. Politics Law Econ. 2023, 23, 207–214. [CrossRef]
- Wang, D.; Zhao, Z.F.; Wang, R.X. Research of land cover classification based on ecognition using obeject-oriented method: A case study in Chenggong Campus of Yunnan University. Yunnan Geogr. Environ. Res. 2013, 25, 76–79. [CrossRef]
- Marselle, M.R.; Hartig, T.; Cox, D.T.C.; de Bell, S.; Knapp, S.; Lindley, S.; Triguero-Mas, M.; Böhning-Gaese, K.; Braubach, M.; Cook, P.A.; et al. Pathways linking biodiversity to human health: A conceptual framework. *Environ. Int.* 2021, 150, 106420. [CrossRef]
- Habel, J.C.; Gossner, M.M.; Schmitt, T. Just beautiful?! What determines butterfly species for nature conservation. *Biodivers. Conserv.* 2021, 30, 2481–2493. [CrossRef]
- 34. Daniels, J.; Hill, G.; Rossetti, K.; Sanchez, S.; Hornfeldt, J. At-Risk Butterfly Captive Propagation Programs to Enhance Life History Knowledge and Effective Ex Situ Conservation Techniques. *J. Vis. Exp.* **2020**, *156*, e60591. [CrossRef]
- 35. Liang, H.; He, Y.-D.; Theodorou, P.; Yang, C.-F. The effects of urbanization on pollinators and pollination: A meta-analysis. *Ecol. Lett.* **2023**, *26*, 1629–1642. [CrossRef] [PubMed]
- Cox, D.T.C.; Gaston, K.J. Human–nature interactions and the consequences and drivers of provisioning wildlife. *Philos. Trans. R. Soc. B Biol. Sci.* 2018, 373, 20170092. [CrossRef] [PubMed]
- 37. Jaturas, N.; Sing, K.W.; Wilson, J.J.; Dong, H. Butterflies in urban parks in the Bangkok Metropolitan Region, Thailand. *Biodivers. Data J.* **2020**, *8*, e56317. [CrossRef]
- Lindemann-matthies, P. The Influence of an Educational Program on Children's Perception of Biodiversity. J. Environ. Educ. 2002, 33, 22–31. [CrossRef]
- 39. Pilgrim, S.; Smith, D.; Pretty, J. A cross-regional assessment of the factors affecting ecoliteracy: Implications for policy and practice. *Ecol. Appl.* **2007**, *17*, 1742–1751. [CrossRef]
- 40. Jimenez, M.F.; Pejchar, L.; Reed, S.E. Tradeoffs of using place-based community science for urban biodiversity monitoring. *Conserv. Sci. Pract.* 2021, *3*, e338. [CrossRef]
- 41. Karmakar, P.; Mishra, A.; Borah, C.; Deka, A. Diversity and spatial distribution of butterflies in different macrohabitat of North East India. *Int. J. Trop. Insect Sci.* **2022**, *42*, 3671–3686. [CrossRef]
- 42. Ternisien, M.; Deschamps-Cottin, M.; Lizée, M.-H.; March, L.; Robles, C.; Vila, B. How butterfly communities are structured and have changed in urbanized areas of Marseille: A 12-year monitoring survey. *Urban Ecosyst.* **2023**, *26*, 1427–1438. [CrossRef]

- 43. Soanes, K.; Taylor, L.; Ramalho, C.E.; Maller, C.J.; Parris, K.M.; Bush, J.; Mata, L.; Williams, N.S.G.; Threlfall, C.G. Conserving urban biodiversity: Current practice, barriers, and enablers. *Conserv. Lett.* **2023**, *16*, e12946. [CrossRef]
- 44. Zhu, L.A. Landscape Design of Mountain Campus in Chenggong New Campus of Yunnan University. *Mod. Landsc. Archit.* 2013, 10, 55–59.
- 45. Yi, Z.Y. Analysis of campus landscape resources and tourism development prospects driven by cultural tourism—Taking Chenggong Campus of Yunnan University as an example. *Sustain. Dev.* **2023**, *13*, 699–709. [CrossRef]
- 46. Garcia, R.A.; Cabeza, M.; Rahbek, C.; Araújo, M.B. Multiple Dimensions of Climate Change and Their Implications for Biodiversity. *Science* 2014, 344, 1247579. [CrossRef] [PubMed]
- Ma, B.; Zhang, B.; Jia, L. Spatio-temporal variation in China's climatic seasons from 1951 to 2017. J. Geogr. Sci. 2020, 30, 1387–1400. [CrossRef]
- 48. Trenberth, K.E. What are the Seasons? Bull. Am. Meteorol. Soc. 1983, 64, 1276–1282. [CrossRef]
- China Meteorological Administration. Division of Climatic Seasons. Available online: https://www.cma.gov.cn/zfxxgk/gknr/ flfgbz/bz/202307/t20230712_5642647.html (accessed on 10 May 2023).
- 50. Pollard, E. A method for assessing changes in the abundance of butterflies. Biol. Conserv. 1977, 12, 115–134. [CrossRef]
- Royer, R.A.; Austin, J.E.; Newton, W.E. Checklist and "Pollard Walk" Butterfly Survey Methods on Public Lands. *Am. Midl. Nat.* 1998, 140, 358–371. [CrossRef]
- 52. Technical Guidelines for Biodiversity Monitoring—Butterflies. Available online: https://english.mee.gov.cn/Resources/ standards/Eco_Environment/201605/t20160512_337611.shtml (accessed on 7 October 2021).
- 53. Gu, Z.; Gu, L.; Eils, R.; Schlesner, M.; Brors, B. circlize Implements and enhances circular visualization in R. *Bioinformatics* 2014, 30, 2811–2812. [CrossRef]
- 54. Handcock, M.S.; Hunter, D.R.; Butts, C.T.; Goodreau, S.M.; Morris, M. statnet: Software Tools for the Representation, Visualization, Analysis and Simulation of Network Data. *J. Stat. Softw.* **2008**, *24*, 1–11. [CrossRef]
- Turbelin, A.J.; Malamud, B.D.; Francis, R.A. Mapping the global state of invasive alien species: Patterns of invasion and policy responses. *Glob. Ecol. Biogeogr.* 2017, 26, 78–92. [CrossRef]
- 56. Wang, S.; Xie, Y. China Species Red List (Vol3—Inveterbrate); Higher Education Press: Beijing, China, 2005.
- 57. Hill, M.O. Diversity and Evenness: A Unifying Notation and Its Consequences. Ecology 1973, 54, 427–432. [CrossRef]
- 58. Chao, A.; Gotelli, N.J.; Hsieh, T.C.; Sander, E.L.; Ma, K.H.; Colwell, R.K.; Ellison, A.M. Rarefaction and extrapolation with Hill numbers: A framework for sampling and estimation in species diversity studies. *Ecol. Monogr.* **2014**, *84*, 45–67. [CrossRef]
- 59. Chao, A.; Kubota, Y.; Zelený, D.; Chiu, C.H.; Li, C.F.; Kusumoto, B.; Yasuhara, M.; Thorn, S.; Wei, C.L.; Costello, M.J.; et al. Quantifying sample completeness and comparing diversities among assemblages. *Ecol. Res.* **2020**, *35*, 292–314. [CrossRef]
- Arjona, J.M.; Ibáñez-Álamo, J.D.; Sanllorente, O. Mediterranean university campuses enhance butterfly (Lepidoptera) and beetle (Coleoptera) diversity. Front. Ecol. Evol. 2023, 11, 1130557. [CrossRef]
- 61. Chao, A.; Chiu, C.-H.; Villéger, S.; Sun, I.-F.; Thorn, S.; Lin, Y.-C.; Chiang, J.-M.; Sherwin, W.B. An attribute-diversity approach to functional diversity, functional beta diversity, and related (dis)similarity measures. *Ecol. Monogr.* **2019**, *89*, e01343. [CrossRef]
- 62. Leinster, T.; Cobbold, C.A. Measuring diversity: The importance of species similarity. *Ecology* **2012**, *93*, 477–489. [CrossRef]
- Hsieh, T.C.; Ma, K.H.; Chao, A. iNEXT: An R package for rarefaction and extrapolation of species diversity (Hill numbers). *Methods Ecol. Evol.* 2016, 7, 1451–1456. [CrossRef]
- 64. Wilkinson, L. ggplot2: Elegant graphics for data analysis by H. Wickham. Biometrics 2011, 67, 678-679. [CrossRef]
- Lang, Y.; Yakun, D.; Baige, M.; Yanqiong, P. Diversity of butterfly communities in Gaoligong region of Yunnan. *Biodivers. Sci.* 2021, 29, 950–959. [CrossRef]
- 66. Dixon, P. Vegan, a package of R functions for community ecology. J. Veg. Sci. 2003, 14, 927–930. [CrossRef]
- 67. Sharma, N.; Sharma, S. Assemblages and seasonal patterns in butterflies across different ecosystems in a sub-tropical zone of Jammu Shiwaliks, Jammu and Kashmir, India. *Trop. Ecol.* **2021**, *62*, 261–278. [CrossRef]
- 68. Xu, J.; Wang, J. Analysis of the main elements and implications of the Kunming-Montreal Global Biodiversity Framework. *Biodivers. Sci.* 2023, 31, 23020. [CrossRef]
- Jiu, H.Q.; Hui, Y.C.; Shan, W.; Wang, Z.Z. A Preliminary Study on Community Diversity of Butterfly in Kunming. J. Northwest For. Univ. 2008, 23, 147–150.
- Zhang, Y.; Tu, X.Y.; Chen, Y.S.; Liu, N. Investigation on butterflies diversity inside and outside a new university campus in Jiangxi. J. Anhui Agric. Sci. 2011, 39, 4682–4683. [CrossRef]
- 71. Wang, X.Y.; Yuan, X.Z. Preliminary study on butterfly species diversity in Chongqing downtown area. *Resour. Dev. Mark.* 2008, 24, 815–819.
- Xu, Z.B.; Zhang, X. Investigation on Butterfly Resource in Binhu Campus of Huaibei Normal University. *Anhui Agric. Sci. Bull.* 2017, 23, 22–25. [CrossRef]
- Hu, S.J. Preliminary field survey of butterflies on Xishan Hill (Kunming, Yunnan Province, China). J. Res. Lepid. 2009, 41, 60–69. [CrossRef]
- Huang, Q.X.; Zhang, Z.; Ma, H.Y. Characterization of butterfly diversity in urban parks in Kunming under multiple landscape dimensions. *Chin. J. Ecol.* 2023, 42, 2193–2203. [CrossRef]
- 75. Wang, L.M.; Li, C.Y.; YIn, J.; Shi, W.; Wang, Y.H.; Yi, C.H.; He, Q.J. Structure and species diversity of butterfly community in Wenshan city. *China J. Agric. Sci.* 2023, *36*, 1336–1345. [CrossRef]

- 76. Lin, Z.Y.; Yang, C.; Zhu, E.J.; Ren, X.P.; Zhang, Z.W.; He, Q.J.; Yi, C.H. Study on the diversity of butterflies in Xichou County, Yunnan Province. *J. Sichuan Agric. Univ.* **2019**, *37*, 404–410. [CrossRef]
- 77. Wu, S.; Li, Y.; Yang, K.H.; Li, L.; Zeng, W.B.; Cai, M.F.; Liu, Y.; Zhang, K.; Xu, Y. Butterfly diversity and nestedness on fragmented woodlots in the Huaxi University Town, Guizhou. *Sichuan J. Zool.* **2023**, *42*, 579–585. [CrossRef]
- Lin, H.W.; Wang, C.J.; Yang, L.; Zhao, D.Y.; Zhou, K.L.; Ying, M.H.; Pan, Z.X. Effects of urbanization on butterfly diversity of Taizhou. *Sichuan J. Zool.* 2018, 37, 541–547. [CrossRef]
- 79. Sing, K.W.; Dong, H.; Wang, W.Z.; Wilson, J.J. Can butterflies cope with city life? Butterfly diversity in a young megacity in southern China. *Genome* **2016**, *59*, 751–761. [CrossRef] [PubMed]
- 80. She, J.Y.; HAn, D.; Wang, C.; Yin, L.Q.; Sun, Z.K.; Han, C.H. Butterfly diversity in Pocket Parks at urban core of Beijing. *J. Chin. Urban For.* **2022**, *20*, 1–6. [CrossRef]
- Sing, K.W.; Luo, J.S.; Wang, W.Z.; Jaturas, N.; Soga, M.; Yang, X.Z.; Dong, H.; Wilson, J.J. Ring roads and urban biodiversity: Distribution of butterflies in urban parks in Beijing city and correlations with other indicator species. *Sci. Rep.* 2019, *9*, 7653. [CrossRef] [PubMed]
- 82. Han, D.; Zhang, C.; Wang, C.; She, J.; Sun, Z.; Zhao, D.; Bian, Q.; Han, W.; Yin, L.; Sun, R.; et al. Differences in response of butterfly diversity and species composition in urban parks to land cover and local habitat variables. *Forests* **2021**, *12*, 140. [CrossRef]
- 83. Glatz-Jorde, S.; Jungmeier, M.; Hradetzky, R.; Berger, D. The IUCN Green List as a tool for protected area management—The example of City meets Nature. *J. Prot. Mt. Areas Res. Manag.* **2020**, *12*, 50–54. [CrossRef]
- 84. Verma, A.; Arya, M.K. Proposed multipurpose project at pancheshwar in the western Himalaya affects rich butterfly diversity: A conservation concern. *J. Insect Conserv.* 2021, 25, 89–107. [CrossRef]
- 85. Cabette, H.S.R.; Souza, J.R.; Shimano, Y.; Juen, L. Effects of changes in the riparian forest on the butterfly community (Insecta: Lepidoptera) in Cerrado areas. *Rev. Bras. Entomol.* **2017**, *61*, 43–50. [CrossRef]
- 86. Sharma, K.; Acharya, B.K.; Sharma, G.; Valente, D.; Pasimeni, M.R.; Petrosillo, I.; Selvan, T. Land use effect on butterfly alpha and beta diversity in the Eastern Himalaya, India. *Ecol. Indic.* **2020**, *110*, 105605. [CrossRef]
- Fox, R.; Harrower, C.A.; Bell, J.R.; Shortall, C.R.; Middlebrook, I.; Wilson, R.J. Insect population trends and the IUCN Red List process. J. Insect Conserv. 2019, 23, 269–278. [CrossRef]
- 88. Lin, F.M.; Yuan, X.Z.; Wu, Y.Y.; Liu, H. Diversity of butterfly in different habitat types in rapid urbanization area. *Chin. J. Ecol.* **2012**, *31*, 2579–2584. [CrossRef]
- 89. Ohwaki, A.; Tanabe, S.; Nakamura, K. Effects of anthropogenic disturbances on the butterfly assemblage in an urban green area: The changes from 1990 to 2005 in Kanazawa Castle Park, Japan. *Ecol. Res.* **2008**, *23*, 697–708. [CrossRef]
- 90. Lin, Y.; Huang, S.J.; Fang, W.Q.; Zhao, Y.J.; Huang, Z.L.; Zheng, R.X.; Huang, J.K.; Dong, J.Y.; Fu, W.C. Butterfly communities vary under different urbanization types in city parks. *Animals* **2023**, *13*, 1775. [CrossRef] [PubMed]
- 91. Gupta, H.; Tiwari, C.; Diwakar, S. Butterfly diversity and effect of temperature and humidity gradients on butterfly assemblages in a sub-tropical urban landscape. *Trop. Ecol.* **2019**, *60*, 150–158. [CrossRef]
- 92. Ducatez, S.; Sayol, F.; Sol, D.; Lefebvre, L. Are urban vertebrates city specialists, artificial habitat exploiters, or environmental generalists? *Integr. Comp. Biol.* **2018**, *58*, 929–938. [CrossRef]
- Kuussaari, M.; Toivonen, M.; Heliölä, J.; Pöyry, J.; Mellado, J.; Ekroos, J.; Hyyryläinen, V.; Vähä-Piikkiö, I.; Tiainen, J. Butterfly species' responses to urbanization: Differing effects of human population density and built-up area. *Urban Ecosyst.* 2021, 24, 515–527. [CrossRef]
- 94. Nielsen, M.E.; Nylin, S.; Wiklund, C.; Gotthard, K. Evolution of butterfly seasonal plasticity driven by climate change varies across life stages. *Ecol. Lett.* 2023, *26*, 1548–1558. [CrossRef]
- 95. Paul, M.; Sultana, A. Studies on butterfly (Insecta: Lepidoptera) diversity across different urban landscapes of Delhi, India. *Curr. Sci.* **2020**, *118*, 819–827. [CrossRef]
- Crossley, M.S.; Smith, O.M.; Berry, L.L.; Phillips-Cosio, R.; Glassberg, J.; Holman, K.M.; Holmquest, J.G.; Meier, A.R.; Varriano, S.A.; McClung, M.R.; et al. Recent climate change is creating hotspots of butterfly increase and decline across North America. *Glob. Chang. Biol.* 2021, 27, 2702–2714. [CrossRef] [PubMed]
- 97. Garbuzov, M.; Ratnieks, F.L.W. Quantifying variation among garden plants in attractiveness to bees and other flower-visiting insects. *Funct. Ecol.* **2014**, *28*, 364–374. [CrossRef]
- Feber, R.E.; Smith, H.L.; Macdonald, D.W. The effects on butterfly abundance of the management of uncropped edges of arable fields. J. Appl. Ecol. 1996, 33, 1191–1205. [CrossRef]
- 99. Kaiser, A.; Merckx, T.; Van Dyck, H. The urban heat island and its spatial scale dependent impact on survival and development in butterflies of different thermal sensitivity. *Ecol. Evol.* **2016**, *6*, 4129–4140. [CrossRef] [PubMed]
- Bai, Y.F.; Wang, Z.H.; Liu, M.Y.; Zhou, Y.; Leng, T.T. Urban heat island effect of Chenggong district in Kunming, China. *Environ.* Eng. Manag. J. 2019, 18, 1591–1598. [CrossRef]
- 101. Ao, S.C.; Ye, L.; Liu, X.Y.; Cai, Q.H.; He, F.Z. Elevational patterns of trait composition and functional diversity of stream macroinvertebrates in the Hengduan Mountains region, Southwest China. *Ecol. Indic.* **2022**, 144, 109558. [CrossRef]
- 102. Miao, B.G.; Peng, Y.Q.; Yang, D.R.; Kubota, Y.; Economo, E.P.; Liu, C. Climate and land-use interactively shape butterfly diversity in tropical rainforest and savanna ecosystems of southwestern China. *Insect Sci.* **2021**, *28*, 1109–1120. [CrossRef]
- 103. Baldock, K.C.R. Opportunities and threats for pollinator conservation in global towns and cities. *Curr. Opin. Insect Sci.* 2020, 38, 63–71. [CrossRef]

- Semeraro, T.; Scarano, A.; Buccolieri, R.; Santino, A.; Aarrevaara, E. Planning of urban green spaces: An ecological perspective on human benefits. Land 2021, 10, 105. [CrossRef]
- 105. Nason, L.D.; Eason, P.K. Urban yards as potential conservation space: Large, diverse gardens may be valuable resource patches for butterflies. *Urban Ecosyst.* **2023**, *26*, 1573–1588. [CrossRef]
- Qiu, L.; Lindberg, S.; Nielsen, A.B. Is biodiversity attractive?—On-site perception of recreational and biodiversity values in urban green space. *Landsc. Urban Plan.* 2013, 119, 136–146. [CrossRef]
- Lang, B.J.; Dixon, P.M.; Klaver, R.W.; Thompson, J.R.; Widrlechner, M.P. Characterizing urban butterfly populations: The case for purposive point-count surveys. *Urban Ecosyst.* 2019, 22, 1083–1096. [CrossRef]
- 108. Yin, J.; Fu, P.; Cheshmehzangi, A.; Li, Z.; Dong, J. Investigating the Changes in Urban Green-Space Patterns with Urban Land-Use Changes: A Case Study in Hangzhou, China. *Remote Sens.* **2022**, *14*, 5410. [CrossRef]
- Ries, L.; Debinski, D.M.; Wieland, M.L. Conservation Value of Roadside Prairie Restoration to Butterfly Communities. *Conserv. Biol.* 2001, 15, 401–411. [CrossRef]
- He, M.Y.; Ran, N.; Jiang, H.Q.; Han, Z.M.; Dian, Y.Y.; Li, X.X.; Xie, D.; Bowler, P.A.; Wang, H. Effects of landscape and local factors on the diversity of flower-visitor groups under an urbanization gradient, a case study in Wuhan, China. *Diversity* 2022, 14, 208. [CrossRef]
- 111. Wang, J.; Zheng, L.; Liu, H.; Xu, B.; Zou, Z. The effects of habitat network construction and urban block unit structure on biodiversity in semiarid green spaces. *Environ. Monit. Assess.* **2020**, *192*, 179. [CrossRef] [PubMed]
- 112. Tam, K.C.; Bonebrake, T.C. Butterfly diversity, habitat and vegetation usage in Hong Kong urban parks. *Urban Ecosyst.* 2016, 19, 721–733. [CrossRef]
- 113. Saarinen, K.; Valtonen, A.; Jantunen, J.; Saarnio, S. Butterflies and diurnal moths along road verges: Does road type affect diversity and abundance? *Biol. Conserv.* 2005, *123*, 403–412. [CrossRef]
- 114. Sweaney, N.; Lindenmayer, D.B.; Driscoll, D.A. Is the matrix important to butterflies in fragmented landscapes? *J. Insect Conserv.* **2014**, *18*, 283–294. [CrossRef]
- 115. Ojianwuna, C.C.; Enwemiwe, V.N. Spatial distribution of butterflies in different macrohabitat in a university campus in Southern-Nigeria. *Int. J. Trop. Insect Sci.* **2021**, *41*, 2657–2668. [CrossRef]
- 116. Nagase, A.; Kurashina, M.; Nomura, M.; MacIvor, J.S. Patterns in urban butterflies and spontaneous plants across a University campus in Japan. *Pan-Pac. Entomol.* **2019**, *94*, 195–215. [CrossRef]
- 117. Prudic, K.L.; Oliver, J.C.; Brown, B.V.; Long, E.C. Comparisons of Citizen Science Data-Gathering Approaches to Evaluate Urban Butterfly Diversity. *Insects* **2018**, *9*, 186. [CrossRef] [PubMed]
- 118. Arlettaz, R.; Schaub, M.; Fournier, J.; Reichlin, T.; Sierro, A.; Watson, J.; Braunisch, V. From Publications to Public Actions: When Conservation Biologists Bridge the Gap between Research and Implementation. *BioScience* **2010**, *60*, 835–842. [CrossRef]
- McKinley, D.C.; Miller-Rushing, A.J.; Ballard, H.L.; Bonney, R.; Brown, H.; Cook-Patton, S.C.; Evans, D.M.; French, R.A.; Parrish, J.K.; Phillips, T.B.; et al. Citizen science can improve conservation science, natural resource management, and environmental protection. *Biol. Conserv.* 2017, 208, 15–28. [CrossRef]
- Deguines, N.; Princé, K.; Prevot, A.-C.; Fontaine, B. Assessing the emergence of pro-biodiversity practices in citizen scientists of a backyard butterfly survey. Sci. Total Environ. 2020, 716, 136842. [CrossRef]
- 121. Miller-Rushing, A.; Primack, R.; Bonney, R. The history of public participation in ecological research. *Front. Ecol. Environ.* **2012**, 10, 285–290. [CrossRef]
- Toomey, A.H.; Knight, A.T.; Barlow, J. Navigating the Space between Research and Implementation in Conservation. *Conserv. Lett.* 2017, 10, 619–625. [CrossRef]
- 123. Zhang, J.; Chen, S.; Chen, B.; Du, Y.; Huang, X.; Pan, X.; Zhang, Q. Citizen science: Integrating scientific research, ecological conservation and public participation. *Biodivers. Sci.* **2013**, *21*, 738–749.
- 124. Yang, J.; Xing, D.; Luo, X. Assessing the performance of a citizen science project for monitoring urban woody plant species diversity in China. *Urban For. Urban Green.* 2021, *59*, 127001. [CrossRef]
- 125. Zeng, Q.; Wei, Q.; Lei, G. Contribution of citizen science towards cryptic species census: "many eyes" define wintering range of the Scaly-sided Merganser in mainland China. *Avian Res.* 2018, 9, 6. [CrossRef]
- 126. Zhang, J.; Chen, S.; Cheng, C.; Liu, Y.; Jennerjahn, T.C. Citizen science to support coastal research and management: Insights from a seagrass monitoring case study in Hainan, China. *Ocean. Coast. Manag.* **2023**, 231, 106403. [CrossRef]
- 127. Wang, Z.; Huang, Y.; Luo, X.; Qin, K.; Merz, R.; Zhou, S. Habitat monitoring of an endangered Asian butterfly, Teinopalpus aureus (Lepidoptera: Papilionidae) and change in local residents' conservation awareness. J. Insect Conserv. 2018, 22, 721–729. [CrossRef]
- 128. Ma, F.Z.; Xu, H.G.; Chen, M.M.; Tong, W.J.; Wang, C.B.; Cai, L. Progress in construction of China butterfly diversity observation network (China BON-Butterflies). J. Ecol. Rural. Environ. 2018, 34, 27–36. [CrossRef]
- National Geographic. Citizen Science. Available online: https://education.nationalgeographic.org/resource/citizen-sciencearticle (accessed on 15 August 2023).

Disclaimer/Publisher's Note: The statements, opinions and data contained in all publications are solely those of the individual author(s) and contributor(s) and not of MDPI and/or the editor(s). MDPI and/or the editor(s) disclaim responsibility for any injury to people or property resulting from any ideas, methods, instructions or products referred to in the content.