

MDPI

Article

Assessment of Urban Forest Ecological Benefit Based on the i-Tree Eco Model—A Case Study of Changchun Central City

Hongyu Zhao ¹, Dongliang Zhao ², Xue Jiang ¹,*, Shiyu Zhang ¹ and Zhanlue Lin ³

- Urban Spatial Performance Assessment & Visualization & Decision-Making Laboratory in Cold Region, School of Architecture and Urban Planning, Jilin Jianzhu University, Changchun 130118, China; zhaohongyu@jlju.edu.cn (H.Z.); zhangshiyu@student.jlju.edu.cn (S.Z.)
- Shenzhen New Land Tool Planning & Architectural Design Co., Ltd., Shenzhen 518172, China; zhaodongliang@student.jlju.edu.cn
- ³ Tong Cheng Urban Planning and Design Co., Ltd., Changchun 130022, China; 18626647276@163.com
- * Correspondence: jiangxue@jlju.edu.cn; Tel.: +86-130-7432-1409

Abstract: Urban forests are one of the most ecologically significant systems in urban ecosystems. To make the layout and input-output ratio of urban forests more economically rational for sustainable strategic planning, it is necessary to assess the ecological benefits and ecosystem services of urban forests according to the local geographical characteristics of different cities and analyse their costbenefit relationships. In this study, the i-Tree Eco model was used to assess the ecological benefits of urban forests in terms of four aspects: carbon sequestration and oxygen release, energy saving, rainwater retention, and air quality improvement. To translate them into economic benefits, using mathematical and statistical analysis, the cost-benefit relationship of urban forests with different tree and shrub proportions was analysed, and the impact range of urban forests with different layout types was compared. The research found that: (1) tree species are the main influencing factor of urban forest ecological benefits, (2) linear urban forests have a wider impact range, (3) if the proportion of trees in urban forests in the research area is adjusted to 0.36, the ecological benefits can increase by RMB 0.061 billion per year. We provide efficient and convenient research paths and tools for studying the cost-benefit relationship. By using an i-Tree Eco model, we realized the economic characteristics of urban forests. This research provides quantitative support for the balanced construction of urban ecological civilization and economic benefits. It can provide quantitative support for a balance between urban ecological development, economic development, and spatial optimization.

Keywords: urban forests; ecological benefits; ecosystem services; i-Tree Eco model



Citation: Zhao, H.; Zhao, D.; Jiang, X.; Zhang, S.; Lin, Z. Assessment of Urban Forest Ecological Benefit Based on the i-Tree Eco Model—A Case Study of Changchun Central City. Forests 2023, 14, 1304. https://doi.org/10.3390/f14071304

Academic Editor: Mike McKinney

Received: 16 May 2023 Revised: 22 June 2023 Accepted: 23 June 2023 Published: 25 June 2023



Copyright: © 2023 by the authors. Licensee MDPI, Basel, Switzerland. This article is an open access article distributed under the terms and conditions of the Creative Commons Attribution (CC BY) license (https://creativecommons.org/licenses/by/4.0/).

1. Introduction

Urban forests, as part of the forest ecosystem [1], are the sum of trees and shrubs within a city [2], and provide a large number of measurable ecological service values to the city [3]. Current studies on the ecological service value of urban forests mainly include the assessment of ecological benefits such as carbon sequestration and oxygen release [4], air quality improvement [5,6], cooling and humidification [7], noise reduction, energy saving [8], and rainwater retention [9]. The current methodological models such as carbon tax method [10] and CITYgreen model [11–13] used for urban forest ecological benefit assessment lack the use of climate and other data, which makes the assessment results less accurate. Meanwhile, studies on urban forest ecological benefit assessment are mostly conducted in cities in North America [10] and Europe [6,11], mostly in cities in the United States and the United Kingdom. As for Asia, the studies are mostly concentrated in the Kurdistan Region of Iraq [12], Abu Dhabi [13] in Arabia, and several cities with a warm climate in southern China, such as Nanjing [14,15], Hangzhou [16] and Qingdao [17]. There are very few studies focused on northern cities with a cold climate. Therefore, in this paper, by importing geoclimatic data from the central city of Changchun into the model (data on

Forests 2023, 14, 1304 2 of 17

elevation, wind speed, rainfall, air pollution conditions, etc.), the accuracy of the modelling and technology-assisted assessment results is improved, while increasing the studies on urban forests in cold northern cities.

In this paper, the i-Tree (2021_6.1.36) model is adopted to assess the ecological benefits of urban forests. According to the review of domestic and international studies [18–21], there are two main models used for urban forest ecological benefits assessment: the i-Tree model and the CITYgreen model. The CITYgreen model was developed and applied earlier and is more commonly used, for example: the assessment of the ecological benefits of urban forest in Suzhou City [22], the assessment of the benefits of air purification and carbon sequestration and oxygen release from green areas in Shenzhen City [23], the assessment of the environmental services of trees in the open space of Yogyakarta International Airport [24]. The i-Tree model was applied later in China, for example: the assessment of the economic benefits of urban forests [25], the study of the effects of trees on urban quality, combining air monitoring and the i-Tree model [6], and the ecosystem assessment of urban green spaces in the UK [15]. However, the function module of the i-Tree model is more focused and able to assess the ecological benefits of different types of urban forests. Its study area can be as large as a city or as small as a courtyard, and the analysis results are highly accurate, although the data required is more complex.

Changchun has been called a 'Forest City' since the pseudo-Manchu period because of its rich forest resources. The central urban area of Changchun has a land area of 609.40 km² and a population of approximately 4.25 million people; as of 2019, the green coverage rate of the built-up areas in the region has reached 41%, with a per capita park green space of 14 m² [26]. However, after the founding of the People's Republic of China, Changchun, as a heavy industrial base of new China, vigorously developed industry and neglected urban ecological problems. The urban forest area in the central city was continuously encroached upon. In the 21st century, people have gradually realised the importance of urban ecology, and urban forests are gradually recovering, which provides good assessment conditions.

The objectives of this research are: (1) to import geoclimatic data from Changchun into the model to improve the accuracy, and then to compare the resulting ecological benefits for analysis; (2) to convert urban forest ecological benefits into economic benefits, and analyse its economic cost-ecological benefits relationship to provide an economical urban forest construction strategy for Changchun City; and (3) to obtain an optimal urban forest spatial layout and the optimal tree cover in residential areas through comparative analysis.

2. Materials and Methods

2.1. Research Data

2.1.1. Study Area

Changchun is located in a severely cold area with an annual average temperature of $4.6\,^{\circ}$ C, an average temperature of $-15.1\,^{\circ}$ C in the coldest month (January), and an average temperature of $23.1\,^{\circ}$ C in the hottest month (July). The average annual sunshine time is 2688 h, the average annual rainfall is 576.1 mm, the frost-free period is 140–150 days, and the plant growth cycle is short, with distinctive regional climatic characteristics [27]. By 2019, the greening coverage rate of the built-up area of Changchun City reached 41%, and park green space $14\,\mathrm{m}^2$ per capita [28], with good basic conditions for assessing the ecological benefits of urban forests.

2.1.2. Data Acquisition and Processing

Urban forests are the sum of trees and shrubs within the city. Accordingly, common tree and shrub species in Changchun City were selected as the source of data analysis. First, statistical analysis was conducted based on the results of the tree species and shrub species inventory in residential areas [29] and parks in Changchun [30], see Appendix A. Tree species and shrub species with planting frequencies greater than 60% were selected as experimental materials for this urban forest ecological benefit assessment. A total of

Forests 2023, 14, 1304 3 of 17

33 common woody species in Changchun were selected, including 20 tree species and 13 shrub species.

To get the evaluation results of the ecological benefits of transformation of urban forests, the i-Tree Eco model was adopted in this research. The calculation process involves the conversion of benefits from energy saving, carbon sequencing and oxygen release, air quality improvement, and rainwater retention (see Section 2.2.2). A random sample inventory of urban forest trees and shrubs in the central city of Changchun was conducted. Thirty-seven circular sample plots of about 400 m² were investigated according to the requirements, and data of 1026 tree and shrub individuals were obtained.

The inventory mainly included data of tree and shrub diameter at breast height (the diameter of a tree or shrub measured at breast height, which is typically at 1.3 m above the ground), total tree height (the vertical distance from the base of the tree to the highest point of the tree, including the crown), height of live trees (the vertical distance from the base of the tree to the highest point of the tree, excluding the crown), height of base crown (the height at which the lowest branches of the tree or shrub start), north—south crown width (the horizontal distance from the northern edge to the southern edge of the tree or shrub's crown) and east—west crown width (the horizontal distance from the eastern edge to the western edge of the tree or shrub's crown). The ecological benefits ratio of trees and shrubs are calculated as an estimate, which is used to help government make more reasonable decision judgments. Since this process does not involve specific planting plants, the method of average estimation was adopted individually, and the weighted average of tree and shrub species data were acquired separately (as in Table 1).

Categories	Average Diameter at Breast Height (cm)	Average Total Tree Height (m)	Average Height of Live Trees (m)	Average Height of Base Crown (m)	Average North– South Crown Width (m)	Average East– West Crown Width (m)
Trees	22.35	12.23	12.23	3.46	7.35	6.58
Shrubs	6.6	4.52	4.52	1.09	2.41	2.32

Table 1. Research data on common tree and shrub species in urban forests.

2.2. Research Methods

2.2.1. Outline

The outline of the study in this paper is shown in Figure 1. First, geoclimatic data such as elevation, area, population, frost-free period, and average annual temperature of the study area were submitted to the i-Tree Eco model in advance. Then the data was imported into the new version of the model before it could be used. During the use of the model, the Longjia Airport Weather Station in Changchun City was first selected as the meteorological data support for this study, and then a plot of sample area (400 m²) was set, and trees and shrubs were stratified. Subsequently, in order to compare the differences in benefit creation among different tree species, including rainwater interception, carbon sequestration and oxygen release, air quality improvement, and energy conservation, we investigated sample area and obtained data on 1026 tree and shrub individuals. The data includes diameter at breast height, total height of trees, height of live trees, height of crown base, north-south crown width, east-west crown width, crown loss rate, crown death rate, and crown transparency. Some were incorporated with their weighted average, including diameter at breast height, total tree height, live tree height, basal crown height, north-south crown width, and east-west crown width, and the other data were incorporated with the individual data.

Forests 2023, 14, 1304 4 of 17

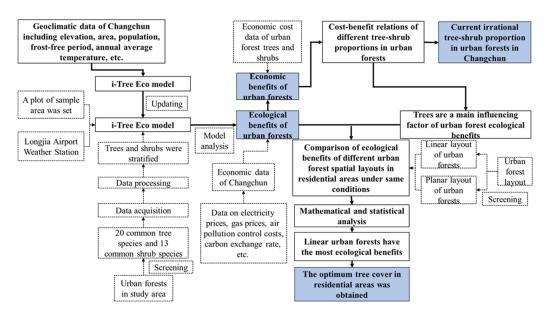


Figure 1. Block diagram of the study.

To convert ecological benefits into economic benefits, economic data (data on electricity prices, gas prices, air pollution control costs, etc.) needed to be set according to the actual situation; model defaults were used for data that are not priced, e.g., carbon exchange rate and rainwater runoff avoidance prices (Figure 2). Finally, according to the model calculation results, the average annual ecological benefits of common trees and shrubs in Changchun urban forests were derived.

Data > Inventory Value > Benefit Prices		
Adjust your Benefit Prices (advanced users)		
Notes: • For future reference, use the CSV Export button in the ribbon above • You may change the values below and update their associated Repo		
Measurement Units: English		
Benefit Prices		
Electricity in Y (CNY)/kWh:	0.64	
Heating in Y (CNY)/therm:	8.02	
Carbon in Y (CNY)/ton:		
Avoided Runoff in Y (CNY)/gallon:		
Carbon Monoxide (CO) in Y (CNY)/ton:	1200	
Ozone (O3) in Y (CNY)/ton:	1200	
Nitrogen Dioxide (NO2) in Y (CNY)/ton:	1200	
Sulfur Dioxide (SO2) in Y (CNY)/ton:	1200	
Particulate Matter less than 2.5µm (PM2.5) in Y (CNY)/ton:	1200	
For any prices left blank above, and other values such as Pollution	on Prices, the most cur	rent values will be used for processing. These values will be listed in the footnotes of reports after processing.
A curreny exchange rate is needed to convert some of these	prices:	
Currency Exchange Rate: 1.00 US Dollar = Y (CNY) 6.	48 Get today's rate	

Figure 2. Economic data setup.

To compare and analyse the relationship between the economic cost and annual benefits of urban forest in different spatial layouts, residential land with an area of 1 ha was selected and calculated at the residential greening rate of 35% or higher. The proportion of trees and shrubs were divided by a difference of 5% for each level, and their economic costs and annual benefits were calculated separately.

In order to analyse the spatial layout of urban forest with optimal ecological benefits, two types of spatial layouts of urban forest with more obvious ecological benefits, linear (column planting, forest belt) and planar (group planting, forest planting), were selected by combining the results of ecological benefit assessment of common trees and shrubs in urban forest, and the advantages and disadvantages of ecological benefits generated by both were analysed in the method of controlling variables.

Forests 2023, 14, 1304 5 of 17

First, the same number of plants were arranged in the same land area. However, the comparison of the annual ecological benefits of trees and shrubs reveal that the average single plant annual ecological benefit of shrubs is only 0.04 of that of trees. The energy saving benefit for constructions is negative, and the ecological benefit improvement for urban forest is negligible, hence a comparative analysis was conducted by replacing plants with the same number of trees.

As shown in Figures 3 and 4, the same number of trees were laid out in a 1 ha plot in a linear and a planar pattern, respectively. Based on the calculation principle of energy saving benefit of the i-Tree Eco model, the influenced range of the plants on constructions is 3–18 m. Hence the influenced range of urban forest for the two spatial layouts are obtained separately, being 6402.49 m² in the planar layout and 15,388.40 m² in the linear layout.

$$Tree\ coverage = \frac{sum\ of\ canopy\ projection\ area}{total\ residential\ area} \times 100\% \tag{1}$$

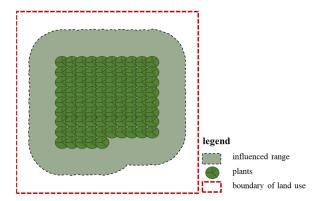


Figure 3. Diagram of the spatial layout of the faceted urban forest.

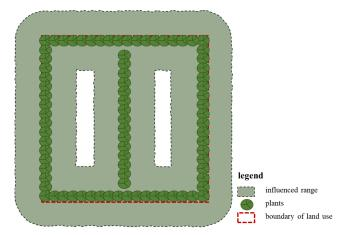


Figure 4. Illustration of the spatial layout of the linear urban forest.

By using the method of mathematical and statistical analysis, the influence of different tree—shrub proportions on the relationship between economic cost and annual benefit of urban forest construction was analysed, and the optimum tree—shrub proportion was achieved with the most suitable cost—benefit relationship. Finally, the results were analysed to get the optimal urban forest spatial layout pattern by arranging the same number of urban forests in the same area but with different spatial layout patterns.

2.2.2. Operation Principle of the i-Tree Eco Model

The i-Tree Eco model was used to assess the ecological benefits of urban forests in terms of four aspects: carbon sequestration and oxygen release, rainwater retention, energy

Forests 2023, 14, 1304 6 of 17

saving, and air quality improvement. The model's algorithms and principles are shown in Table 2.

Table 2. Opera	ation principle of	f i-Tree Eco model ecological benefit assessment.
----------------	--------------------	---

Ecological Benefits	Impact Factor	Calculation Method	Base Price	
Energy _	Leaf area index	Based on the amount of electricity and	Electricity	
saving benefit	Canopy cover	natural gas consumed to reduce or increase the same temperature as the tree community	Gas	
Carbon sequestration	Chest diameter distribution	Based on carbon tax on the same amount of carbon dioxide from direct carbon storage	Carbon tax	
and oxygen release — benefit	Canopy cover	and indirect carbon reduction, and the total	0	
_	Tree growth	amount of oxygen generated	Oxygen	
Air quality improvement	Tree species	Based on taxes on direct absorption,	A	
benefit	Canopy cover	indirect abatement and BVOC emissions of the same amount of air pollutants	Air pollution tax	
	Annual rainfall	Annual government funding for rainwater		
Rainwater retention	Leaf area index	and erosion management based on the same amount of rainwater that is directly	Government funding for	
benefit	Canopy cover	retained by the tree canopy and indirectly protected for water quality and flood control	rainwater management	

The i-Tree Eco model was used to calculate the benefits of carbon sequestration and oxygen release of urban forests based on tree growth models and is related to tree species, DBH, canopy size, and growth. The i-Tree Eco model first estimated the ecological benefits of carbon sequestration and oxygen release in urban forests. Then, based on the estimated CO_2 uptake and O_2 production and combined with the carbon tax standards and the price of O_2 , it worked out the economic value of the urban forests in terms of carbon sequestration and oxygen release [31] through the substitution method.

The calculation of rainwater retention benefits in urban forests using the i-Tree Eco model required a combination of annual rainfall and economic data for the study area and was closely related to the leaf area and canopy size of the trees. The model's calculation of rainwater retention benefits focused on retention, but also involved transpiration and infiltration processes. Rainwater retention benefits were calculated using the following Equation (2) [9].

$$I = C + E = P - TH - D \tag{2}$$

where: I (mm) is the interception.

C (mm) is the amount of water held by the leaves.

E (mm) is the amount of water evaporated from the leaves.

P (mm) is the amount of rainfall.

TH (mm) is the amount of rainfall penetrated.

D (mm) is the amount of rain dripping from the leaves.

Based on the amount of money invested annually by the local government to protect public facilities from flood damage, the amount of money needed to capture the rainwater runoff from the urban forest was calculated, and the ecological benefits of rainwater retention from the urban forest were finally obtained and translated into economic benefits.

The energy saving benefits of the urban forest influence energy consumption mainly through the shading of the building by the trees, providing evaporative cooling, and blocking cold winter winds. It all depends on the distance of the trees from the building. In the i-Tree Eco model, when the trees were 3–18 m away from the building, there was an energy saving benefit for the first and second floors of the building [32]. The i-Tree Eco model calculated the energy saving benefit of the urban forests by calculating the amount

Forests 2023, 14, 1304 7 of 17

of electricity and natural gas consumed to reduce or increase the same temperature, and finally, based on the price of electricity and natural gas, converted it into economic value.

Urban forests are able to absorb gaseous pollutants such as NO_2 , SO_2 , O_3 , VOC, PM2.5 and PM10 from the air to improve air quality and provide fresh air. The i-Tree Eco model was used to calculate the air quality improvement benefits by calculating the rate of pollutant removal by trees with the following Equation (3) [33].

$$F = V_d \times C \tag{3}$$

where:

 V_d (m/s) is the settling velocity of the gaseous pollutant.

 $C(g/m^3)$ is the concentration of the gaseous pollutant.

The total amount of air pollutants removed by urban forests was finally attained, and the economic value of air quality improvement by urban forests was calculated based on the funds invested by the government for air quality improvement through the substitution method.

3. Results

3.1. Analysis of Rainwater Retention Benefit of Urban Forests

During rainfall, a portion of the rainfall is intercepted by vegetation while another portion reaches the ground. The portion that reaches the ground partially infiltrates into the soil and the remainder forms surface runoff [34]. In the process of urbanisation, impervious surfaces increase on a large scale, leading to increased surface runoff. The leaf surfaces of trees and shrubs in urban forests can reduce surface runoff by trapping and storing rainwater, and their root systems can contribute to the infiltration rate of rainwater from the soil, thereby reducing surface runoff [35].

After calculation and analysis (as shown in Table 3), the rainwater retention benefit of 20 common tree species in Changchun was 95.78 m 3 /year, generating an economic value of RMB 1467.24/year, with an average single tree rainwater retention benefit of 4.79 m 3 /year. The rainwater retention benefit of 13 common shrub species in Changchun was 2.63 m 3 /year, generating an economic value of 40.34 yuan/year, with an average single shrub water retention benefit of 0.20 m 3 /year. The average rainwater retention benefit per tree is 23.66 times greater than that per shrub, which shows that tree species far exceed shrub species in terms of rainwater retention.

Table 3. Analysis of average rainwater retention benefit per plant of common trees and shrubs in Changchun City.

Catagories	Rainwater Retention Benefits			
Categories	(m ³ /Year)	(RMB/Year)		
Trees	95.78	1467.24		
Shrubs	2.63	40.34		
Per tree	4.79	73.36		
Per shrub	0.20	3.10		

3.2. Analysis of Carbon Sequestration and Oxygen Release Benefit of Urban Forests

An important function of trees and shrubs is their ability to sequester carbon and release oxygen by directly absorbing CO2 from the air to form wood and foliar biomass [36] and releasing oxygen through photosynthesis (O2). The model analysis showed, under the same conditions, that the total carbon storage of 20 different tree species was 3715.42 kg, equivalent to RMB 4526.19. The carbon sequestration benefits were 633.85 kg/year, creating an economic value of RMB 772.05/year; oxygen release benefits were 485.86 kg/year, and the price of oxygen production according to the Specification for the Assessment of Forest Ecosystem Service Functions (LY/T1721-2008) was RMB 1000/ton, which translated into

Forests 2023, 14, 1304 8 of 17

an economic benefit of 485.86 RMB/year (Table 4). The total carbon storage of shrubs of 13 different shrub species under the same conditions was 151.55 kg, equivalent to RMB 184.66; the total carbon sequestration and oxygen release benefit was 101.09 kg/year, which was converted into an economic value of RMB 80.55/year. The total carbon sequestration benefit was 45.94 kg/year, creating an economic value of 25.40 yuan/year; the oxygen release benefit was 55.15 kg/year, which translated into an economic benefit of RMB 55.15/year (Table 4).

Table 4. Analysis of carbon sequestration and oxygen release benefits of common trees and shrubs in Changchun.

Categories	Carbon Storage		Carbon Sequestration Benefits		Oxygen Release Benefits	
Categories	(kg)	(RMB)	(kg/Year)	(RMB/Year)	(kg/Year)	(RMB/Year)
Trees	3715.42	4526.19	633.85	772.05	485.86	485.86
Shrubs	151.55	184.66	45.94	25.40	55.15	55.15
Per tree	185.77	226.31	31.69	38.60	24.29	24.29
Per shrub	11.66	14.20	3.53	1.95	4.24	4.24

The data analysis showed that the average carbon storage per tree of 20 common tree species in Changchun was 185.77 kg, which was converted into an economic value of RMB 226.31. The average carbon sequestration and oxygen release benefit is 56.00 kg/year, with an economic value of RMB 62.90/year. The average carbon storage per shrub of 13 common shrub species in Changchun was 11.66 kg, which was converted into an economic value of RMB 14.20. The average carbon sequestration and oxygen release benefit was 7.78 kg/year, creating an economic value of RMB 6.20/year. The average carbon storage ratio of common trees to shrubs in Changchun was 16:1; the average annual carbon sequestration and oxygen release benefit ratio was about 10:1. Thus, both the carbon storage and annual carbon sequestration and oxygen release benefits of tree species were much higher than those of shrub species.

3.3. Analysis of the Air Quality Improvement Benefits of Urban Forests

With urbanisation, air pollution is increasing. Air pollution poses a clear hazard to human health, especially to people suffering from respiratory diseases [36,37]. Urban forests can improve air quality by absorbing gaseous pollutants (e.g., CO, CO, CO, CO, CO, CO, CO, and intercepting particulate matter (PM 2.5) through the surface of the leaves, and it is an effective way to mitigate air pollution in the long term.

The benefits of trees and shrubs on air quality improvement were measured by quantifying the ability of common tree and shrub species in Changchun to remove CO, O_3 , NO_2 , SO_2 , PM 2.5 and other pollutants using the i-Tree Eco model. The annual air quality improvement benefit of 20 common trees in Changchun was 68,010.51 g/year, which translated into an economic benefit of RMB 89.94/year. The average benefit per tree was 3400.53 g/year. The air quality improvement benefit of 13 common shrubs in Changchun was 362.56 g/year, which translated into an economic benefit of RMB 0.46/year, while the average benefit per tree is 27.89 g/year. Table 5 showed that the ratio of air quality improvement benefits of trees and shrubs was 195.5:1. Although the air quality improvement benefits per tree were relatively low, the air quality improvement capacity of tree species was much higher than that of shrubs.

Forests 2023, 14, 1304 9 of 17

Categories		Trees	Shrubs	Per Tree	Per Shrub
	CO	382.72	11.34	19.14	0.87
Pollution	O_3	2809.44	76.54	140.47	5.89
removal	NO_2	2741.40	65.20	137.07	5.02
(g/year)	SO_2	1635.77	42.52	81.79	3.27
	PM 2.5	60,441.18	166.96	3022.06	12.84
Aggre	gate	68,010.51	362.56	3400.53	27.89
Value of	CO	0.51	0.01	0.03	0.00
	O_3	3.72	0.1	0.19	0.01
pollution removal (RMB/year)	NO_2	3.58	0.13	0.18	0.01
	SO_2	2.16	0.04	0.11	0.00
	PM 2.5	79.97	0.18	4.00	0.01
Aggregate		89.94	0.46	4.50	0.03

Table 5. Analysis of air quality improvement benefits of common trees and shrubs in Changchun.

Note: 0 is because the value is too small to be displayed.

3.4. Analysis of the Energy Saving Benefits of Urban Forests

Urban forests can achieve energy savings by cooling and keeping buildings warm. McPherson et al. found that urban trees and other vegetation near buildings can lower indoor air temperatures in summer, reducing indoor temperatures by 3 °C, compared to areas of the same building that are not shaded by vegetation. In winter, urban trees can reduce heating costs by acting as windbreaks, lowering wind speeds and reducing the rate of air infiltration into buildings by 50 percent, saving up to 25 percent of potential heating costs annually [35,38].

The i-Tree Eco model was used to calculate the energy saving benefits of trees by the energy consumed to maintain and reduce the same temperature in the process of insulating the building in winter and cooling the building in summer. According to the calculations of this model (Table 6), the energy saving benefit of 20 common tree species in Changchun was RMB 1657.52/year, and the average energy saving benefit per tree was RMB 82.876/year. Meanwhile, 13 common shrub species in Changchun accelerated the building temperature drop during the winter heating period, with an energy saving benefit of RMB $-0.26/{\rm year}$ and an average energy saving benefit per shrub of RMB $-0.02/{\rm year}$.

Catagorias	Heating			Cooling		Aggregate	
Categories	MBTU/Year	RMB/Year	KWH/Year	RMB/Year	KWH/Year	RMB/Year	RMB/Year
Trees	18.396	1476.36	154.492	98.88	128.548	82.28	1657.52
Shrubs	0	-0.39	-0.039	0	0.338	0.26	-0.26
Per tree	0.9198	73.818	7.7246	4.944	6.4274	4.114	82.876
Per shrub	0	-0.03	-0.003	0	0.026	0.02	-0.02

Table 6. Analysis of energy savings benefits of common trees and shrubs in Changchun.

Note: MBTU is British thermal unit, based on the default price of 80.22 yuan/MBTU. 0 is because the value is too small to display.

3.5. Analysis of the Annual Ecological Benefits of Urban Forests in the Central City of Changchun

According to the linear layout of urban forests, the tree coverage rate was calculated (as in Equation (1)) as 29.81%, indicating that the cost–benefit of urban forest reaches the equilibrium state when the greening rate in residential areas is 35% and the tree coverage rate is 29.81%. Based on the results of the assessment analysis of the i-Tree Eco model (Table 7), the ecological benefits of the 20 common trees were RMB 4472.61/year, with an average ecological benefit of 223.64 yuan/year per tree. The energy saving benefit was the highest at 37.1%, followed by the rainwater retention benefit at 32.8%, the carbon sequestration and oxygen release benefit at 28.1%, and the lowest was the air quality improvement benefit at 2.0%. The ecological benefit of 13 common shrubs was RMB 123.16/year, with an average ecological benefit of RMB 9.47/year per shrub. The carbon

Forests 2023, 14, 1304 10 of 17

sequestration and oxygen release benefit were the most significant at 65.4%, followed by the rainwater retention benefit at 32.8%, the air quality improvement benefit at 2.1%, and the energy savings benefit was negative at -0.3%. The average annual ecological benefit ratio of individual trees to shrubs was 23.6:1.

Table 7. Anal	vsis of annua	l ecological bene	fits of common	trees and shrub	s in Changchun.

Categories	Carbon Sequestration and Oxygen Release Benefits (RMB/Year)	Energy Efficiency Savings (RMB/Year)	Rainwater Retention Benefits (RMB/Year)	Air Quality Improvement Benefits (RMB/Year)	Total Benefits (RMB/Year)
Trees	1257.91	1657.52	1467.24	89.94	4472.61
Shrubs	80.55	-0.26	40.34	2.53	123.16
Per tree	62.90	82.88	73.36	4.50	223.64
Per shrub	6.20	-0.02	3.10	0.19	9.47

According to the results of field research, the ratio of common trees and shrubs in Changchun urban forests was about 1:3. The common planting spacing is 3–8 m for trees and 1–5 m for shrubs [39,40]. The spacing of trees and shrubs in this study was taken as the median, with 5.5 m spacing for trees and 2.5 m for shrubs. An urban forest of 1 ha created ecological benefits of about RMB 51,400/year. Based on the land-cover data of the central urban area, using the Symbology function under the GIS platform and the Calculate Geometry tool to display the land-cover data (Figure 5), the urban forest area of the central urban area of Changchun was calculated to be 96.55 km², accounting for 15.84% of the central urban area (as shown in Table 8). It can be determined that the ecological benefit of urban forest in the central city of Changchun was about RMB 496 million/year.

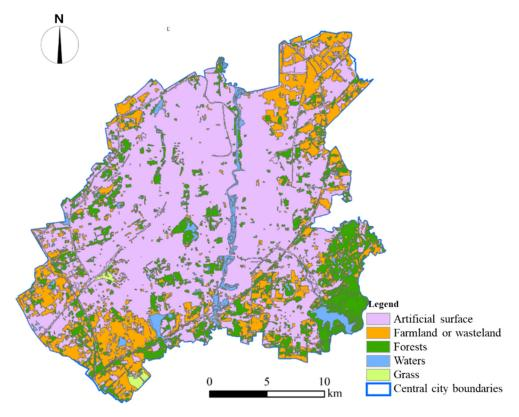


Figure 5. Land Cover Classification Map of Changchun Central City.

Forests 2023, 14, 1304 11 of 17

Table 8. Land cover classification in the central city of Changchun.

	,	
Type of Land Cover	Area (km²)	Proportion

Type of Land Cover	Area (km²)	Proportion (%)
Artificial surface	381.49	62.6
Agricultural land or wasteland	107.66	17.67
Forests	96.55	15.84

21.40

2.30

609.4

3.51

0.38

100

3.6. Cost-Benefit Analysis of Urban Forests

Waters

Grass Total area

Referring to the prices posted on a website that provides large-scale supply of plants from all over the country in China (https://www.yuanlin.com/ (15 August 2021), the average economic cost of 20 common trees is about RMB 642/plant, and the average economic cost of 13 common shrubs is about RMB 83/plant. Comparative analysis shows that the ratio of annual benefit to economic cost gradually increases with the proportion of trees, but the growth rate exhibits a gradual decline.

To investigate the economic costs and annual benefits comprehensively, the average economic cost of RMB 66,784.22 and annual ecological benefit of RMB 20,327.3 were used to compare with Table 9. It was found that when the percentage of trees was between 35% to 40%, it is closest to the mean value, so the percentage of trees in the range 35% to 40% is subdivided in the difference of 1% per level (as in Table 9). If the ratio of trees and shrubs is adjusted to 9:16, the annual ecological benefit of an urban forest of 1 ha will be 58,100 yuan/year, and the ecological benefit of urban forests in the central city of Changchun will be about RMB 561 million/year. Urban forests can create an additional benefit of 65 million yuan per year. The comparative analysis of the calculated results shows that the economic costs and annual benefits of urban forest construction is closest to the mean value when the tree proportion is 36%. When the percentage of trees is in the range of 0% to 36%, the annual ecological benefits increase more rapidly than the economic costs of urban forest construction; when the proportion of trees is in the range of 36% to 100%, the annual ecological benefits increase more slowly than the economic costs (Figure 5).

Table 9. Effect of different proportions of trees and shrubs on economic costs and annual ecological benefits.

Trees: Shrubs	Number of Trees (Plants)	Number of Shrubs (Plants)	Cost (RMB)	Annual Benefits (RMB)	Annual Benefits/Costs
0:100	0	560	46,480	5303.2	0.1141
5:95	23	446	52,124.16	9479.60	0.1819
10:90	40	364	56,202.31	12,497.23	0.2224
15:85	53	302	59,286.80	14,779.59	0.2493
20:80	63	253	61,701.36	16,566.24	0.2685
25:75	71	214	63,642.86	18,002.86	0.2829
30:70	78	182	65,237.92	19,183.12	0.2940
35:65	84	155	66,571.67	20,170.03	0.3030
40:60	88	132	67,703.47	21,007.51	0.3103
45:55	92	113	68,675.95	21,727.10	0.3164
50:50	96	96	69,520.55	22,352.05	0.3215
55:45	99	81	70,260.93	22,899.90	0.3259
60:40	102	68	70,915.25	23,384.07	0.3297
65:35	104	56	71,497.71	23,815.06	0.3331
70:30	106	46	72,019.52	24,201.17	0.3360
75:25	108	36	72,489.69	24,549.07	0.3387
80:20	110	28	72,915.52	24,864.17	0.3410
85:15	112	20	73,303.00	25,150.88	0.3431
90:10	113	13	73,657.09	25,412.89	0.3450
95:5	114	6	73,981.93	25,653.25	0.3468
100:0	116	0	74,280.99	25,874.55	0.3483

Forests 2023, 14, 1304 12 of 17

4. Discussion

4.1. Tree Species Selection in Greenland Construction Based on Ecological Benefit Analysis in Changchun

The comparative analysis of the calculated results shows that the economic costs and annual benefits of urban forest construction is closest to the mean value when the tree proportion is 36%. When the percentage of trees is in the range of 0% to 36%, the annual ecological benefits increase more rapidly than the economic costs of urban forest construction; when the proportion of trees is in the range of 36% to 100%, the annual ecological benefits increase more slowly than the economic costs (Figure 5). From the benefits analysis of rainwater interception, carbon sequestration and oxygen release, air quality improvement, and energy conservation, the ecological benefit of tree species is much higher than that of shrub species. The comparison of the various types of benefits of tree and shrub species showed that the tree species far exceeded the shrub species in both individual and annual benefits. Especially, the shrub species had a negative energy saving benefit for buildings. Therefore, tree species are the main influencing factor of urban forest ecological benefits for Changchun.

Although many scholars have conducted assessments of urban forest ecology in terms of air quality, carbon sequestration and oxygen release, rainwater interception, and energy conservation [9,21,22,27], there is still relatively little research targeted to specific proportion references for urban central urban areas. Therefore, this paper is also an extension of existing research. From the cost–benefit analysis results, selecting the appropriate proportion of tree species can bring maximum benefits. Based on the results of Figure 5, when the planting ratio of trees and shrubs is 1:3, the economic cost for 1 ha of residential area is about RMB 63,642.86, and the annual ecological benefit created is about RMB 18,002.86. Thus, both cost and annual benefit are relatively low. When the ratio of trees and shrubs is adjusted from 1:3 (25:75) to 9:16 (36:64), the economic cost increases by 4.98%, but the annual ecological benefits grow by 13.03%.

4.2. Tree Species Coverage Could Be Considered as One of the Indicators in Residential Area Design

The research results of scholar Tenley M indicate that socioeconomic factors at the community level are usually related to urban vegetation coverage [38], and this study is also an extension of this research. This study not only focuses on vegetation coverage, but also concludes that tree coverage is a key indicator. The results of tree coverage rate fits with the results of Zhang Li's research on the optimisation strategy of green space planning and design in residential areas that trees can provide the optimal cooling effect when the tree coverage reaches 25% to 30% on residential land with relatively good facilities and environments [40–43]. Considering the 1:3 ratio of trees and shrubs required by the Changchun City Bureau of Landscaping, the number of trees in 1 ha of residential area, at the greening rate of 35%, is 71, and the calculated tree coverage is 24.90%; low in both costs and benefits. Therefore, in addition to the current standards of green space ratio and green space per capita for residential construction, another indicator, the tree coverage ratio, should be added.

The linear layout of urban forest is therefore more conducive to energy efficiency due to its wider exposure to constructions. Furthermore, linear urban forests can be laid out along the road, making them more conducive to the absorption of CO, NO₂, and SO₂ pollutants from vehicle exhausts and the removal of respirable particulate pollutants in the air, such as PM2.5 and PM10. The higher the concentration of carbon dioxide, the faster the carbon absorption rate of urban forests, so urban forests arranged on both sides of the road have better carbon sequestration and oxygen release benefits. The comparison shows that the linear layout of urban forest is more ecologically efficient.

4.3. Strategies for Improving the Ecological Benefits of Urban Forests in Changchun

For urban planning and construction, the spatial layout of linear urban forests has the best ecological benefits based on the ecological benefits analysis of urban forests, followed Forests 2023, 14, 1304 13 of 17

by planar forests (with the same number of trees). According to the document "Overall Urban Design of Changchun City (2017–2035)" released by the Changchun government (http://www.changchun.gov.cn/zjzc/xfzc/201711/t20171127_436505.html (27 November 2017), the construction of green spaces includes green corridor systems and ecological green park systems in the central urban area. To achieve more ecological benefits, we suggest adopting a method that combines linear and planar green spaces to form a flow green corridor system mainly composed of tree species. Specifically, the linear layout refers to the construction of a flow green corridor based on the river system, and the planar layout refers to urban forest patches such as parks.

We suggest that in plant configuration, the proportion of tree species should be more than 36%. At the same time, tree species with high ecological benefits should be planted, including white cuttage, green cuttage, Picea koraiensis, black Chinese pine, poplar, weeping willow, birch, etc. With sufficient funds, the proportion of evergreen trees with high costs and high ecological benefits should be increased, including white cuttage, green cuttage, Picea koraiensis, black Chinese pine, etc. In the absence of sufficient funding, the proportion of deciduous tree species with low costs and relatively high ecological benefits should be increased, including poplar, weeping willow, white birch, etc.

For optimization of street space, the proportion of trees in the street should not be 36%, while in some residential streets, the proportion of trees should be increased accordingly, with trees being the main type. For example, the avenue connecting TOD stations and flowing green spaces improves human thermal comfort through ecological functions such as shading and cooling during hot summers, increasing the likelihood of public travel and recreational activities.

5. Conclusions

This study adopts the quantitative assessment model of urban forest ecological benefits and provides an efficient and convenient research path and tool for the exploration of the ecological benefits, economic benefits, and cost–benefit relationships of urban forests under different regional conditions, thus providing quantitative support for the development of forests and ecological civilisation in the urban area.

We evaluated the ecological benefits of urban forests in the central city of Changchun with the i-Tree Eco model, but it is necessary to apply the data of local tree species, climate, and economic costs to increase the accuracy and relevance of the results. The comparative analysis of the ecological benefits of trees and shrubs in the urban forests indicates that tree species are the main factor affecting the ecological benefits of urban forests.

The cost–benefit analysis of urban forests shows that when the proportion of trees is 0.36, the economic costs and ecological benefits of urban forests reach the mean value, and as the proportion increases, the marginal benefits decrease. When linearly distributed, urban forests show a wider influence and greater ecological benefits. Considering the cost–benefit relationship and the type of spatial layout, the economic costs and ecological benefits of urban forests are balanced at 29.81% tree coverage. The current ecological benefits of urban forests in central Changchun city in terms of carbon sequestration and oxygen release, energy saving, rainwater retention and air quality improvement is worth RMB 496 million/year. If the percentage of trees is adjusted to 0.36, the ecological benefits can be increased by RMB 61 million/year.

In addition, much research has directly calculated ecological benefits through i-Tree Eco models for cold regions. We compared several cities horizontally, such as Hefei (subtropical region) [44] and Shenyang (cold region) [45] but did not find any obvious characteristic conclusions. This is also the limitation of this research; that the calculation is based on limited parameters. We will continue the research comparing our results with the relevant ones horizontally in the following research, to identify key factors and indicators for improving the ecological benefits of urban forests under different climate conditions.

Forests 2023, 14, 1304 14 of 17

Author Contributions: Conceptualisation, H.Z. and D.Z.; methodology, D.Z. and X.J.; software, D.Z.; validation, D.Z., X.J. and H.Z.; formal analysis, D.Z.; investigation, D.Z. and H.Z.; resources, D.Z. and X.J.; data curation, D.Z.; writing—original draft preparation, D.Z. and H.Z.; writing—review and editing, X.J. and Z.L., H.Z. and S.Z.; visualisation, D.Z. and Z.L.; supervision, H.Z.; project administration, H.Z. and X.J.; funding acquisition, H.Z. and X.J. All authors have read and agreed to the published version of the manuscript.

Funding: This research was funded by the National Natural Science Foundation of China (grant number 52178042), Key projects of Jilin Provincial Department of Science and Technology (grant number 20210203213SF), The 13th Five-Year Plan for Education Science in Jilin Province (grant number GH20122), and the Technology Research Project of Jilin Provincial Department of Education in China (grant number JJKH20220299KJ).

Data Availability Statement: Not applicable.

Conflicts of Interest: The authors declare no conflict of interest.

Appendix A

Table A1. Common tree species and shrub species in Changchun urban forest.

Categories	Scientific Name		
	Acer triflorum		
	Betula pendula subsp. mandshurica		
	Catalpa ovata		
	Crataegus pinnatifida		
	Juglans mandshurica		
	Picea koraiensis		
	Picea meyeri		
	Picea wilsonii		
	Pinus tabuliformis var. mukdensis		
T.	Populus alba		
Trees	Prunus davidiana		
	Prunus padus		
	Prunus persica		
	Prunus salicina		
	Prunus sibirica		
	Quercus mongolica		
	Salix babylonica		
	Salix babylonica		
	Syringa reticulata		
	Ülmus alata		
	Acer tataricum subsp. Ginnala		
	Cornus alba		
	Forsythia suspens		
	Hydrangea paniculata		
	Ligustrum obtusifolium		
	Ligustrum quihoui		
Shrubs	Prunus tomentosa		
	Prunus triloba		
	Sorbaria sorbifolia		
	Spiraea japonica		
	Spiraea thunbergii		
	Syringa oblata		
	Weigela florida		

Forests 2023, 14, 1304 15 of 17

Table A2. The unit price for seedlings of 20 common trees in Changchun.

Number	Arbor Species	Diameter at Breast Height (cm)	Unit Price (RMB)
1	Acer triflorum	10	640
2	Betula pendula subsp. mandshurica	10	120
3	. Catalpa ovata	10	200
4	Crataegus pinnatifida	10	200
5	Juglans mandshurica	10	300
6	Picea koraiensis	10	500
7	Picea meyeri	10	3500
8	Picea wilsonii	10	3500
9	Pinus tabuliformis var. mukdensis	10	400
10	Populus alba	10	100
11	Prunus davidiana	10	220
12	Prunus padus	10	550
13	Prunus persica	10	270
14	Prunus salicina	10	300
15	Prunus sibirica	10	400
16	Quercus mongolica	10	600
17	Salix babylonica	10	140
18	Salix babylonica	10	140
19	Syringa reticulata	10	550
20	Ulmus alata	10	200
	Average price		642

Table A3. The unit price of seedlings of 13 common shrubs in Changchun.

Number	Shrub Species	Total Tree Height (cm)	Unit Price (RMB)	
1	Acer tataricum subsp. Ginnala	150	65	
2	Cornus alba	150	20	
3	Forsythia suspens	150	20	
4	Hydrangea paniculata	150	100	
5	Ligustrum obtusifolium	150	50	
6	Ligustrum quihoui	150	90	
7	Prunus tomentosa	150	65	
8	Prunus triloba	150	65	
9	Sorbaria sorbifolia	150	60	
10	Spiraea japonica	150	215	
11	Spiraea thunbergii	150	215	
12	Syringa oblata	150	35	
13	Weigela florida	150	20	
	Average price			

References

- 1. Du, W.W.; Qing, L.M.; Wu, Y.H.; Yu, J. Enhancement of forest ecosystem service function under the concept of park city. *Landsc. Archit.* **2020**, 27, 43–50.
- 2. Jones, N.; Davies, C. Linking the Environmental, Social and Economic Aspects of Urban Forestry and Green Infrastructure. *Future City* **2017**, *7*, 305–313.
- 3. Escobedo, F.J.; Wagner, J.E.; Nowak, D.J.; De la Maza, C.L.; Rodriguez, M.; Crane, D.E. Analyzing the cost effectiveness of Santiago, Chile's policy of using urban forests to improve air quality. *J. Environ. Manag.* 2008, 86, 148–157. [CrossRef] [PubMed]
- 4. Tang, Y.; Shi, T.; Pu, Y.; Shi, Y. Estimation and Spatial Distribution Characteristics of Carbon Storage in Urban Green Space. *Chin. J. Ecol.* **2020**, *39*, 1387–1398.
- 5. Zhang, W.; Sun, N.; Han, Y. Evaluation of the Function of Shanghai Urban Forest Ecosystem in the Purification of the Atmospheric Environment. *J. Chin. Urban For.* **2018**, *16*, 17–21.
- 6. Riondato, E.; Pilla, F.; Sarkar Basu, A.S.; Sarkar Basu, B. Investigating the effect of trees on urban quality in Dublin by combining air monitoring with i-Tree Eco model. Sustain. *Cities Soc.* **2020**, *61*, 102356. [CrossRef]
- 7. Zhang, B.; Wang, W.; He, X.; Zhou, W.; Xiao, L.; Lv, H.; Wei, C. Urban forest characteristics and ecological services in Harbin. *Chin. J. Ecol.* **2017**, *36*, 951–961.

Forests 2023, 14, 1304 16 of 17

8. Andrew, A.; Millward, S.S. Benefits of a forested urban park: What is the value of Allan Gardens to the city of Toronto, Canada? *Landsc. Urban Plan.* **2010**, *100*, 177–188.

- 9. Chen, C.; Sisi, W. Effects of rainfall interception and runoff reduction by urban canopy--Taking the Xicheng Campus of Beijing University of Architecture as an example. *J. Arid. Land Resour. Environ.* **2021**, *35*, 136–142.
- Tingting, C.; Weiguo, J.; Dasheng, C. Research on Tax Policies for Compensation for Ecological Benefits of Carbon Fixation Forests. Ecol. Econ. 2012, 255, 62–65.
- 11. Jantz, C.A.; Manuel, J.J. Estimating impacts of population growth and land use policy on ecosystem services: A community-level case study in Virginia, USA. *Ecosyst. Serv.* **2013**, *5*, 110–123. [CrossRef]
- 12. Huang, C.D.; Shao, Y.; Liu, J.; Chen, J. Temporal analysis of urban forest in Beijing using Landsat imagery. *J. Appl. Remote Sens.* **2007**, *1*, 013534. [CrossRef]
- 13. Solecki, W.D.; Rosenweig, C.; Parshall, L.; Pope, G.; Clark, M.; Cox, J.; Wiencke, M. Mitigation of the heat island effect in urban New Jersey. *Environ. Hazards* **2005**, *6*, 39–49. [CrossRef]
- 14. Jian, L.; Charles, K.; Nowak, N.; David, J. An uncertainty framework for i-Tree eco: A comparative study of 15 cities across the United States. *Urban For. Urban Green.* **2021**, *60*, 127062.
- 15. Raum, S.; Hand, K.L.; Hall, C.; Edwards, D.M.; O'Brien, L.; Doick, K.J. Achieving impact from ecosystem assessment and valuation of urban greenspace: The case of i-Tree Eco in Great Britain. *Landsc. Urban Plan.* **2019**, 190, 103590. [CrossRef]
- Qaro & Akrawee. Assessment of carbon storage and sequestration by using I-tree program for atrush forest/north of iraq. Iragi J. Agric. Sci. 2020, 51, 72–85.
- 17. Birge, D.; Mandhan, S.; Qiu, W.; Berger, A.M. Potential for sustainable use of trees in hot arid regions: A case study of Emirati neighborhoods in Abu Dhabi. *Landsc. Urban Plan.* **2019**, 190, 103577. [CrossRef]
- 18. Lihua, P.; Shuang, C.; Yunxia, L.; Jin, W. Application of the Citygreen model in the evaluation of the benefits of carbon sequestration and runoff reduction in urban green spaces in Nanjing. *Chin. J. Appl. Ecol.* **2007**, *6*, 1293–1298.
- 19. Jinxin, X.; Huijun, Q.; Qianru, W.; Qianru, W.; Shaohua, W.; Wentao, Z.; Yuan, S. Evaluation of Ecological Benefits of Street Trees in Urban Community Based on i-Tree Model. *J. Nanjing For. Univ.* **2019**, *43*, 128–136.
- 20. Pengpeng, L.; Jianguo, C.; Yi, Z.; Ouwen, S.; Jianjian, S. Analysis of the ecological benefits of street trees in the scenic spot around the West Lake in Hangzhou based on the i-Tree model. *Bull. Sci. Technol.* **2019**, *35*, 132–137. [CrossRef]
- 21. Yuyang, Z.; Chunling, Z.; Yunzhai, D.; Yuansen, W. Analysis of the composition and ecological benefits of street trees in Shinan District of Qingdao based on i-Tree model. *Chin. J. Ecol.* **2013**, 32, 1739–1747.
- 22. Luping, Z.; Yongbo, W.; Zhonghua, Z.; Xuejun, Y.; Dongping, G.; Juanchao, T. Evaluation of Suzhou Forest Ecological Benefit Based on CITYgreen Model. *J. Nanjing For. Univ.* **2012**, *36*, 59–62.
- 23. Li, C.; Peiwu, L.; Guicai, L.; Di, S.; Xuezhu, Y. Application of CITYGREEN model to evaluate the efficiency of air purification and carbon fixation and oxygen release in Shenzhen green space. *Acta Ecol. Sin.* **2009**, 29, 272–282.
- 24. Rahmadanti, R.A.; Sulistyantara, B. Environmental service assessment of trees at Yogyakarta International Airport open space using CITYGreen 5.2. *IOP Conf. Ser. Earth Environ. Sci.* **2021**, *879*, 012021.
- 25. Ning, M.; Xingyuan, H.; Xianfeng, S.; Wei, C. Evaluation of Economic Benefit of Urban Forest Based on i-Tree Model. *Chin. J. Ecol.* **2011**, *30*, 810–817.
- 26. Dadong, H. Analysis of the Planning and Construction of the Ecological Green Space System in the Main Urban Park of Changchun City. *Mod. Hortic.* **2018**, *366*, 153–154.
- 27. Guo, P. Research on Campus Landscape Environment Design of Changchun Colleges and Universities Based on Regional Characteristics. Master's Thesis, Hebei University of Science and Technology, Hebei, China, 2018.
- 28. Dadong, H. Analysis on the planning and construction of park green space in the main urban area of Changchun's ecological green space system planning. *Xiandai Hortic.* **2018**, *18*, 153–154.
- 29. Sun, M. Research on Plant Configuration and Ecological Suitability of Green Space in Residential Area of Changchun City. Master's Thesis, Jilin Agriculture University, Changchun, China, 2012.
- 30. Dai, X. Investigation and Application of Garden Plant Diversity in Changchun Park. Master's Thesis, Jilin Agriculture University, Changchun, China, 2016.
- 31. Li, X. Research on Forest Structure and Benefit of Urban Community Based on i-Tree Tools. Master's Thesis, Sichuan Agriculture University, Ya'an, China, 2012.
- 32. McPherson, E.G.; Simpson, J.R. *Carbon Dioxide Reduction through Urban Forestry: Guidelines for Professional and Volunteer Tree Planters*; Department of Agriculture, Forest Service, Pacific Southwest Research Station: Albany, CA, USA, 1999; Volume 171, p. 237.
- 33. Weiting, S.; Yan, W.; Dan, C.; Yi, X.; Xinjun, W. Ecological function and value assessment of urban green space based on i-Tree Eco model—Taking Changzhou Citizen Square as an example. *J. Chang. Inst. Technol.* **2018**, *31*, 16–21.
- 34. Hirabayashi, S. I-Tree Eco Precipitation Interception Model Descriptions. 2012. Available online: https://llibrary.net/document/ qmr23r7y-i-tree-eco-precipitation-interception-model-descriptions.html (accessed on 15 February 2022).
- 35. McPherson, E.G.; Simpson, J.R.; Peper, P.J.; Gardner, S.L.; Vargas, K.E.; Maco, S.E.; Xiao, Q. Piedmont community tree guide: Benefits, costs, and strategic planting. In *PSW-GTR-200*; USDA Forest Service, Pacific Southwest Research Station: Albany, CA, USA, 2006.

Forests 2023, 14, 1304 17 of 17

36. Nowak, D.J.; Crane, D.E.; Stevens, J.C. Air pollution removal by urban trees and shrubs in the United States. *Urban For. Urban Gree.* 2006, *4*, 115–123. [CrossRef]

- 37. Chen, W.Y.; Jim, C.Y. Assessment and valuation of the ecosystem services provided by urban forests. In *Ecology, Planning, and Management of Urban Forests: International Perspectives*; Carreiro, M.M., Song, Y.-C., Wu, J., Eds.; Springer: New York, NY, USA, 2008; pp. 53–83.
- Conway, T.M.; Shakeel, T.; Atallah, J. Community groups and urban forestry activity: Drivers of uneven canopy cover? *Landsc. Urban Plan.* 2011, 101, 321–329. [CrossRef]
- 39. Heisler, G.M. Energy savings with trees. *J. Treeiculture* **1986**, *12*, 113–125. [CrossRef]
- 40. Xiaocong, H.; Zhirong, Z. Discussion on Plant Spacing in Garden Design. Anhui Agric. Sci. 2006, 3, 476–477.
- 41. Jian, Z. The current situation of modern urban landscape design and development trend thinking. *Anhui Agric. Sci.* **2012**, *40*, 6579–6581.
- 42. Yu, W. Exploring the analysis of conservation ecological garden landscape design and plant configuration. *Chin. Foreign Archit.* **2011**, *1*, 105–107.
- 43. Zhang, L. Research on the Optimization Strategy of Green Space Planning and Design for Residential Communities in Hot Summer and Cold Winter Areas. Ph.D. Dissertation, Wuhan University, Wuhan, China, 2018. Available online: https://kns.cnki.net/kcms2/article/abstract?v=jJlylHAC3fphffw6Aiwgr0mehMLJb0NBf_F52LbXx5rXwFxNmdiBSdflQgqcbUY-Y1FpuI-G6 YGB0XQ4e7lPO9exOfv7lTDddIXObPdneMbKIyXba_nkDT4NYixEjVQpZjchkG1gcIE=&uniplatform=NZKPT&language=CHS (accessed on 15 May 2023).
- 44. Lei, Z.; Zemin, W.; Wenyou, W. Comparison of urban forest ecological benefits based on GIS technology—Taking Hefei, Bengbu and Ma'anshan as examples. *J. Northeast. For. Univ.* **2010**, *38*, 82–86.
- 45. Zhibin, H.; Xingyuan, H.; Wei, C.; Yuehui, L.; Haimei, L. Analysis of Urban Forest Structure and Benefit in Shenyang City. *J. Appl. Ecol.* **2003**, *14*, 2108–2112.

Disclaimer/Publisher's Note: The statements, opinions and data contained in all publications are solely those of the individual author(s) and contributor(s) and not of MDPI and/or the editor(s). MDPI and/or the editor(s) disclaim responsibility for any injury to people or property resulting from any ideas, methods, instructions or products referred to in the content.